KANSAS GEOLOGICAL SOCIETY



BULLETIN

Volume 94 Number 3

May - June 2019

Established 1925

IN THIS ISSUE

Will the Arbuckle Group Remain a Viable Disposal Zone in Kansas?*

by

Newell, K. David¹, Peterie, Shelby¹, Killion, Michael¹, DeArmond, Brandy², Ridley, Carrie³, Mandel, Rolfe¹, and Buchanan, Rex¹

Pages 14-20

Mid-Continent Section Meeting Updated Info Pages 11-13






Use Your KGS Library For All Your Printing Needs

Old photos?
Old documents?
We can scan them for you!





We Invite You To join

Kansas Geological Foundation

\$50.00 membership is tax deductible

Call 316-265-8676

Or send checks to: Kansas Geological Foundation 212 N. Market, Ste. 100 Wichita, KS 67202

Table of Contents

Features Will the Arbuckle Group Remain a Viable Disposal Zone in Kansas?*

by

Newell, K. David¹, Peterie, Shelby¹, Killion, Michael¹, DeArmond, Brandy², Ridley, Carrie³, Mandel, Rolfe¹, and Buchanan, Rex¹

Mid-Continent Section Meeting Updated Info

Departments & Columns:

KGS Tech Talks	4
President's Letter	7
Advertiser's Directory	8
Professional Directory	25
Kansas Geological Foundation Cornerstone and KGF News	28 & 29
Kansas Geological Foundation Memorials	30-32
Exploration Highlights	34

ON THE COVER:

Flatirons
West of Boulder, Colorado
Fountain Formation
Conglomeratic Sandstone

CALL FOR PAPERS

The Kansas Geological Society Bulletin, which is published bimonthly both in hard-copy and electronic format, seeks short papers dealing with any aspect of Kansas geology, including petroleum geology, studies of producing oil or gas fields, and outcrop or conceptual studies. Maximum printed length of papers is 5 pages as they appear in the Bulletin, including text, references, figures and/or tables, and figure/table captions. Inquiries regarding manuscripts should be sent to manager@kgslibrary.com or mailed to 212 N. Market, Ste. 100, Wichita, KS 67202. Specific guidelines for manuscript submission appear in each issue of the Bulletin, which can also be accessed on-line at the Kansas Geological Society web site at http://www.kgslibrary.com

SOCIETY Technical Meetings

KGS 2019 Technical Talks

May 8 Kristie Ferguson - Tulsa "Granite Wash-Anadarko Basin"

Technical talks will restart in September

Please remember to check the website for the most up to date information on Technical Talks http://www.kgslibrary.com/techtalks.cfm



Note: For those geologists who need 30 points to renew their licenses, there will be a sign-in sheet at each presentation and also a certificate of attendance.

KANSAS GEOLOGICAL SOCIETY



BOARD OF DIRECTORS

PRESIDENT-ELECT PRESIDENT

Wesley Hansen Tim Lauer

SECRETARY TREASURER Robert Stolzle Aaron Young

DIRECTORS ADVISORS Beth Isern Rocky Milford Ryan Dixon Kent Crisler Doug Davis

COMMITTEE CHAIRMEN

Kent Scribner Advertising Rocky Milford Advisory

Kent Crisler Doug Davis Annual Banquet Bulletin Wesley Hansen

Continuing Education

Distinguished Awards Beth Isern Environmental Kent Matson Field Trip Jerry Honas Randy Teter Fishing Tournament Toby Eck Future Plans Rob Patton <u>Golf</u> <u>Historian</u> Larry Skelton Library Ted Jochems Membership Larry Friend

Nomenclature John H. Morrison, III Beth Isern

Picnic

Public Relations

Shooting Tournament Larry Richardson Technical Programs Doug Davis **Technical Committee** Ryan Dixon

Tim Hellman, Chairman Finance Committee Members: Rocky Milford, Chuck Brewer, David Doyel, and

Tom Funk

BULLETIN STAFF

EDITOR

Wes Hansen (316) 772-6188

ADVERTISING

Kent Scribner

Stelbar Oil Corp. (316) 264-8378

PROFILES/MEMORIALS

Robert Cowdery

EXPLORATION HIGHLIGHTS

John H. Morrison, III

Independent O&G (316) 263-8281

STATE SURVEY

KS Geological Survey (785) 864-3965

SOCIETY NEWS

KGS Library (316) 265-8676

MANAGER

Wes Hansen (part time) (316) 265-8676

EDITORS EMERITUS

Wes Hansen (316) 772-6188 Larry Richardson (316) 262-8427

K.G.S. LIBRARY

PHONE 316-265-8676 FAX 316-265-1013

email: frontdesk@kgslibrary.com or

Web: www.kgslibrary.com

A.A.P.G. DELEGATES

Douglas Davis Wesley Hansen 2021 2021

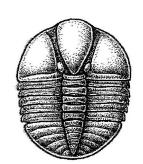
The KGS Bulletin is published bi-monthly by the Kansas Geological Society, with offices at 212 North Market, Wichita, Kansas 67202 Copyright 2019, The Kansas Geological Society and to encourage the exchange and dissemination of technical information related to the Geological profession. Subscription to the *Bulletin* is by membership in the Kansas Geological Society. Limited permission is hereby given by the KGS to photocopy any material appearing in the KGS BULLETIN for the non-commercial purpose of scientific or educational advancement. The KGS, a scientific society, neither adopts nor supports positions of advocacy, we provide this and other forums for the presentation of diverse opinions and positions. Opinions presented in these publications do not reflect official positions of the Society.



Twenty-two Trucks Serving
Kansas—Colorado—Texas—Nebraska—Illinois

DST's

Back Pressure testing (G1 & G2) Slick line services using the same Weatherford Electronic Pressure Gauges used on DST's



1-800-728-5369

FAX 1-785-625-5620

www.trilobitetesting.com trilobite@eaglecom.net

SHOPS LOCATED IN:
Hays, KS
Scott City, KS
Pratt, KS
Hugoton, KS
Oberlin, KS
Clay City, IL

CAN YOU NAME THE CRITTER?

Sponsored by Trilobite Testing, Inc.

Is your paleo up to date?

If you know the name of the trilobite, submit your guess via e-mail to manager@kgslibrary.com

Remember that *Trilobite Testing* is sponsoring your efforts, so be sure to thank Paul Simpson the next time you see him.

CONGRATULATIONS!!
Randy Lilak correctly identified
The last one as: Harpides

Bulletin committee members and PhD's in Paleontology are prohibited from entering.



Kansas Geological Society (KGS) Medallion for Scientific Distinction and Excellence

The Kansas Geological Society (KGS) Medallion for Scientific Distinction and Excellence may be given annually for peer-recognized, sustained significant scientific contributions to all facets of applied Kansas geology, including work either in Kansas or in surrounding states if the latter contributions pertain directly and significantly to Kansas geology. No more than one award may be given each year, an award does not have to be given every year, and members of the KGS Awards Committee that handle nominations for this award cannot nominate themselves for this award. The candidates need not be active KGS members, and they must be living at the time of selection. The primary consideration in the selection of a candidate shall be his or her sustained, published, significant contributions to any facet of Kansas geology. Contributions may be varied in form such as development of geologic concepts, advancement in discovery thinking, and recognized leadership in exploration concepts. Oral and/or written publications in peer-reviewed geological venues is a requisite criterion for any candidate for this award. The name of a candidate shall be presented by the Awards Committee to the KGS Board of Directors for their approval. Once approved, the recipient shall be presented an appropriate award in the form of a medallion or plaque recommended by the Awards Committee and approved by the Board of Directors at the annual business meeting of the society. This is a new award given by the KGS for distinction and achievement in Geological research in Kansas.

Awards Committee members are Sal Mazzullo, Mike Dealy and Alfred James.

President's Letter

Dear KGS members and friends,

Spring is here with warmer weather and rain. Oil prices have improved and at present are holding more or less steady. Our hope of course, is that activity will become stronger as operators recover financially and begin to fund a 2019/2020 drilling program.

Doug Davis and I will be attending the AAPG ACE in San Antonio, TX in May from the 18th through the 22nd as delegates. Doug, of course, is the current President of the Mid -Continent Section. It is our hope that many of you will also attend this meeting to see the current technology and network



with possible future partners and current partners in your exploration programs.

Although we have yet to solve the bookkeeping issue here at the KGS, Beth Isern has made it her mission in life to get this done. At this writing we have yet to get the final consolidation of the KGS and WDL accounts completely merged. We have given AGH until the end of May to get this done. At that point, the KGS Board will need to make the decision to outsource our accounting or hire a qualified in house bookkeeper.

On a positive note, we have hired Madison Moore to our staff at the KGS Library. Madison will graduate from Wichita State this May. She has not been hired as a book-keeper, but is working well with both Rhonda (on data entry, filing, and banking duties) and Angela with reproduction of logs, maps and geo reports. By all accounts she is a fast learner and does things accurately. She is also a really pleasant addition here at the KGS.

The 24th Annual KGF Spring Mixer will be held at the Wichita Petroleum Club on Thursday, May 23rd from 4:30 to 8:00 PM. One does not have to be a member of the KGF to attend, but we do encourage you to join our endeavor to continue to integrate donated logs etc. into our files and onto the WDL. As always, hors D'oeurves, beer and wine will be provided. The KGF also funds student scholarships and grants-in-aid for research related to Kansas geology. Donations to defray the costs of this event and new memberships will be greatly appreciated.

On a personal note, I turned 68 on April 9th. Betty and I along with a recently widowed friend spent that week in the Big Cedar area south of Branson, MO. On a trip to Dogwood Canyon, I remained in the bar and grill, with my sore knee, while Betty and our friend traipsed into the canyon. As I sat at the bar eating a cup of chili and nursing a couple of light beers, I stared at a waterfall through the floor to ceiling windows. I began to wax melancholy. I started thinking about "what have I done in my life for the benefit of others expecting no reward or accolade." I found that I was sorely lacking in that endeavor. Each of us need to start thinking those same thoughts. Help and respect everyone. Ask nothing for your efforts.

Bye for now,

Wes

AAPG Section Meeting Updates

May 2019 AAPG ACE May 18-22

San Antonio, TX

September 2019 Rocky Mountain September 15-18

Cheyenne, WY

October 2019 Mid-Continent October 5-8

Wichita, KS

Eastern October 12-16 Columbus, OH

Gulf Coast October 23-25

Houston, TX

ADVERTISER 'S DIRECTORY	
Dawson Geophysical Company Duke Drilling Kansas Geological Foundation Lockhart Geophysical Murfin Drilling Company, Inc PARAGON Geophysical Services, Inc PetroBase Explorer Professional Directory Trilobite Testing Walters Digital Library	page 2 33 23 33 33 2 10 25 6 2 &21

Log in to Walters Digital Library At

www.kgslibrary.com

Log in as our guest and see the Society's Database

A convenient way to see what you might want to order!

Call or email your order to:

316-265-8676

frontdesk@kgslibrary.com

ADVERTISER 'S RATES: 2019

Full Page	B&W	Color
6 issues	\$2,000	\$2,500
3 issues	\$1,080	\$1,325
1 issue	\$480	\$525
1/2 Page		
6 issues	\$1,000	\$1,500
3 issues	\$540	\$825
1 issue	\$225	\$350
1/4 Page		
6 issues	\$600	\$900
3 issues	\$325	\$525
1 issue	\$150	\$250
1/8 Page		
6 issues	\$300	\$500
3 issues	\$175	\$325
1 issue	\$75	\$185
Professional Ad (Bu	siness Card)	
6 issues	\$90	\$180

For one-time ads, call Kent Scribner at 316-264-8378

ANNOUNCEMENT KANSAS GEOLOGICAL FOUNDATION

Per a Notice that was distributed to owners of seismic data that has been stored under the auspices of the Kansas Seismic Exchange (KSE), circumstances have occurred such that the storage of those contents have had to be removed from that library, as of December 31, 2018.

In the interest of preservation of the unique data, gathered over many decades, and which has inherent value, the Kansas Geological Foundation (KGF) became involved in a process to assist in the transfer of the data out of KSE facilities. As of December 31, 2018, the KSE relocated all seismic data in their library to the Wichita facility of Underground Vaults and Storage (UVS), located at 707 E. 33rd St. North, Wichita, KS 67219.

The owners of the data had the option, via Notice, to either recover their records/data, or make a tax deductible contribution related to that data to the KGF. If, at the end of a two year period ending December 31, 2020, data is not claimed by respective owners, it will automatically be transferred as to ownership from the owners of the KSE to the KGF.

The KSE has agreed to release index files, plat maps, and other reference items that relate to the stored data to the KGF. The KGF plans to relocate these reference files to a facility within the Kansas Geological Society and Library (KGS). Library members will be able to access these files and, for fees yet to be determined, obtain copies of plats, etc, such that if they wish to access actual data at the UVS facility, that can be accomplished by individuals who have access codes, which will be controlled by UVS and the KGF.

Various elements related to these processes are still being worked out, and the KGF will provide updates in the near future as to additional details. For those members of the KGF who have supported its efforts such as the major accomplishments related to the development of the Walters Digital library and the ongoing integration project, the KGF Board wishes to express deep gratitude. We will also closely monitor progress of this new undertaking and carefully evaluate cost/benefit of it into the future. Should it become infeasible to continue, we will exercise options to discontinue our involvement with the activity.

Robert F. Walters Digital Library

Log in as our Guest username: guest password: guest

316-265-8676



Let Us Print Your Geo Reports

And Save Your Time For Finding More Oil & Gas

Top Quality Color Printing For Our Membership

Email your files to: kgsorders@gmail.com

PetroBase Explorer

Search. Map. Analyze.

Explorer integrates Production & Well Data with greater clarity and ease!

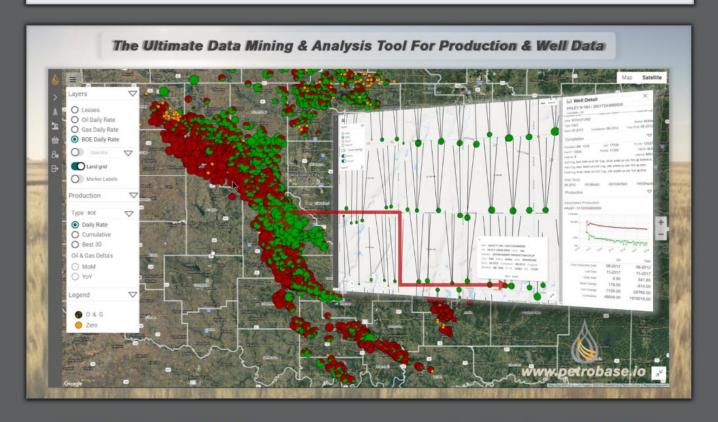
Advanced Google Mapping
Sophisticated Production Plots
Decline Curve Analysis
Normalized Type Curves
Well Completions & Intents
Personalized Areas of Interest

A valuable tool for anyone in the Oil & Gas Industry including Geologist, Engineers, Investors, Office and Field personnel.

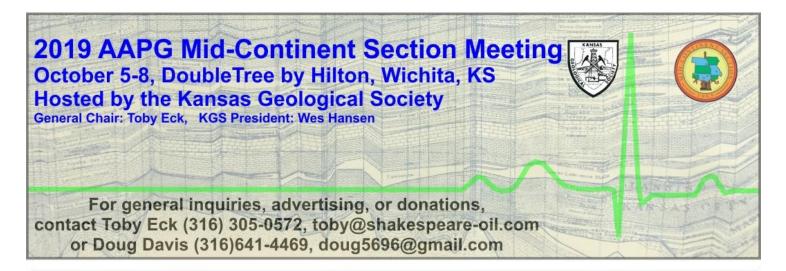
For more information visit www.petrobase.io/explorer

TRY IT FOR FREE

www.petrobase-explorer.net/signup



Kyle@PetroBase.net | 316.755.6850 ~ For additional information contact ~ James@PetroBase.net | 316.204.7413



Submit an Oral or Poster Abstract by May 15, 2019

Send <u>oral</u> abstract and contact info in a Word document to Tandis Bidgoli: <u>bidgolit@missouri.edu</u>
Send <u>poster</u> abstract and contact info in a Word document to Franek Hasiuk: <u>franek@kgs.ku.edu</u>
Authors will receive notification of acceptance by May 31, 2019

GREAT LINEUP OF WORKSHOPS/SHORT COURSES

- Mississippian Core (to be determined)
- Seismic Attributes (Marfurt)
- Digital Borehole Geology (Doveton)
- Machine Learning in Oil and Gas (AAPG DPA)

Call today for advertising opportunities at the convention, on our website, and in our program.

ACE 2019 in San Antonio, TX May 18-22

Please plan to attend to make this year's convention a success.

2019 Mid-Continent Section Meeting Wichita, KS October 5-8, 2019

Calling on all geologists, young and old, to come to this meeting in support of all the volunteers giving their time to the Kansas Geological Society's hosting of this meeting









Andrew Eck General Chairman toby@shakespeare-oil.com

October 3-4 Fleid Trip:

Chester and Upper Meramec of NE Oklahoma and NW

Arkansas (Stack Play)

Leaders: Dr. Cory Godwin and Dr. James Puckette OSU

October 5-6 Short Courses:

Seismic Attributes of the Mississippian by Dr. Kurt Marfurt OU

Bore Hole Logging by Dr. John Doveton KGS

Machine Learning and Analytics Hosted by Dr. Susan Nash AAPG

October 7 All-Convention Luncheon 11:30 am- 1:15 pm

Dr. David Houseknecht USGS New Alaskan Oil Discoveries

Young Professional and Student "Meet & Greet"

Alumni Gatherings

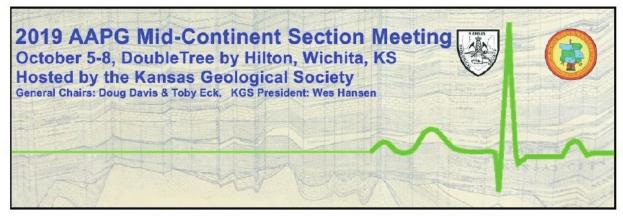
October 8 Division of Professional Affairs Luncheon 11:30 am to 1:15 pm

John Jordan, President DPA

Financial Support for the Mid-Continent Section Meeting

Every six years the Kansas Geological Society hosts the AAPG Mid-Continent Section Convention. It will be held at the DoubleTree by Hilton October 3-8, 2019. The convention will have between 500 and 700 geologists, geophysists, and petroleum engineers attending from across the entire country. Also there will be both local and national companies exhibiting. The Finance Committee respectfully requests both company and individual financial support. Please contact us at your convenience with any questions that you may have. Respectfully submitted,

Douglas Davis, Finance Chair doug5696@gmail.com 316-641-4469 James Beilman Finance Co-Chair jbeilman@mulldrilling.com 316-264-6366



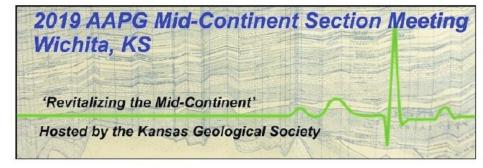
Submit an Oral or Poster Abstract by May 15, 2019

Oral and Poster abstracts of up to 2,000 characters (not including spaces) must be submitted to the respective Technical Chairperson, Tandis Bidgoli or Franek Hasiuk, by May 15, 2019.

Send oral abstract and contact info in a Word document to Tandis Bidgoli: bidgolit@missouri.edu
Send poster abstract and contact info in a Word document to Franek Hasiuk: franek@kgs.ku.edu
Authors will receive notification of acceptance by May 31, 2019

Technical Program Themes:

- New Stratigraphic and Structural Concepts for Mid-Continent Plays
- Advancing Mature Plays Through New Technologies
- Wastewater, Seismicity, and Other Challenges for Mid-Continent Production
- Mid-Continent Shale Plays: Woodford, SCOOP/STACK and Beyond
- C02 Utilization and Storage in Mid-Continent Reservoirs
- Petrophysics, Diagenesis, and Chemostratigraphy of Mid-Continent Plays





Booths: \$800, includes 1 full registration and a booth from Sunday afternoon until Tuesday afternoon (October 6-8)

Call for education/non profit pricing! Booths are 8' by 10'

Sponsors: Bronze:\$500-999 Sponsors over \$100 will have their names printed in the convention program

Silver: \$1,000-2,499 Bronze and up sponsors will have their company logo printed in convention programs Gold: \$2,500-4,999 Gold sponsors and up will have advertising space on the convention website and the

Platinum: \$5,000-9,999 web-based event application Diamond: \$10,000+

Program advertising: Full page color advertisement \$2,500

 Full page B&W advertisement
 \$1,500

 1/2 page B&W
 \$800

 1/4 page B&W
 \$400

 Business card
 \$100

Will the Arbuckle Group Remain a Viable Disposal Zone in Kansas?*

by

Newell, K. David¹, Peterie, Shelby¹, Killion, Michael¹, DeArmond, Brandy², Ridley, Carrie³, Mandel, Rolfe¹, and Buchanan, Rex¹

*this manuscript is an abbreviated version of Newell and others (in review), to be published in *Current Research in Earth Sciences* (an online research forum on the Kansas Geological Survey website; www.kgs.ku.edu).

ABSTRACT

Industrial and municipal wastewater and oilfield brines have been disposed into the Cambrian-Ordovician Arbuckle Group for decades in the Mid-Continent. In parts of south-central Kansas, static fluid levels (SFLs) in Arbuckle disposal wells are close to the surface, in some localities at depths <100 ft. In some wells SFLs are rising a few feet annually. This begs the question of whether the volume of disposed water sent into the Arbuckle is in danger of exceeding its storage capacity in some localities.

Most information about Arbuckle SFLs in Kansas is derived from annual testing of 49 Class-I disposal wells, which are overseen by the Kansas Department of Health and Environment. A few Class-II wells that dispose of oilfield brines (administered by the Kansas Corporation Commission) could also be utilized to better understand movement of water in the Arbuckle.

INTRODUCTION

The Cambrian-Ordovician Arbuckle Group in Kansas has been utilized for decades for wastewater disposal by industrial, municipal, and oilfield facilities. Increases in earthquakes in northern Oklahoma and southern Kansas since 2011 (Peterie and others, 2018) have put fluid and pressure movement within the Arbuckle under scrutiny. In addition, fluid levels are rising in wells open to this unit. These fluid levels are within 100 ft of the surface in some areas and the Arbuckle locally may be reaching a limit to the amount of water that can be injected into it.

CLASS-I and CLASS-II DISPOSAL WELLS

Two types of disposal wells – Class I and Class II – are relevant to fluid disposal in the Arbuckle. Class-I disposal wells serve industrial and municipal facilities and are regulated by the Kansas Department of Health and Environment (KDHE). Class-II wells dispose of fluids associated with oil and gas production and are overseen by the Kansas Corporation Commission (KCC).

Forty-nine active Class-I disposal wells in Kansas send hazardous and non-hazardous waste water into the Arbuckle. This disposal water, by regulation, must enter the unit by means of gravity (personal communication, Mike Cochran, KDHE, 2016). Conversely, Class-II wells can be pumped and pressured up to hydrofracturing pressure (personal communication, Ryan Hoffman, KCC, 2016).

By law, each facility with one or more Class-I wells must have at least one well annually tested for fluid pressure, and the static fluid level (SFL) must be measured in every well annually. The testing usually includes measuring pressures several times down the borehole in a fall-off test (see Earlougher, 1977, p. 77-85). A graphical engineering construct -- a Horner Plot (Horner, 1951) -- is generally utilized to project the interim pressures to a final estimated formation pressure (P*).

¹Kansas Geological Survey, University of Kansas, Lawrence, KS 66047

²Kansas Department of Health and Environment, Bureau of Environmental Remediation, Topeka KS 66612

³Kansas Department of Health and Environment, Bureau of Water/Geology, Topeka KS 66612

TABLE 1. Class-I and -II disposal wells -- two sets of rules and characteristics that apply to two classes of disposal wells.

CLASS-I DISPOSAL WELLS

Regulated by KDHE

Gravity feed of effluent

SFL, downhole pressure, tested annually, with mechanical integrity testing

Injection volume continually recorded & reported monthly

Mostly industrial/municipal waste water

Injected water can be nearly fresh to dense

50 active wells in Kansas; 49 dispose into Arbuckle

Entire Arbuckle usually accessed

Individual well disposal volume can be prolific

Annual collective disposal volume is nearly constant 2010-18 Arbuckle disposal volume = ~85,000,000 bbls/yr Represents 10.9% of all water sent into the Arbuckle

99.9% of all Class-I disposed water goes into Arbuckle

CLASS-II DISPOSAL WELLS

Regulated by KCC

Pressurized injection allowed

Mechanical integrity tested every 5 years

Injection volume recorded by various means; reported yearly

Mostly oilfield water

Injected water is mostly dense & saline

~5000 active wells in Kansas; ~2725 dispose into Arbuckle

Mostly upper Arbuckle accessed

Collective well disposal volume is prolific

Annual collective disposal volume varies with energy price 2010-18 Arbuckle disposal volume = \sim 715,000,000 bbls/yr Represents 89.1% of all water sent into the Arbuckle

80.5% of all Class-II disposed water goes into Arbuckle

The Oil and Gas Wells Database maintained by the Kansas Geological Survey (2019) lists 44,164 Class-II disposal wells. Of these wells, approximately 16,600 are now permitted for use. There are two kinds of Class-II wells: enhanced oil recovery (EOR) and salt-water disposal (SWD), with present-day EOR and SWD wells numbering about 11,600 and 5,000 respectively.

EOR wells are those wells in which formation water, co-produced with oil or gas, is cycled back to the pay zone in water-flood operations. If production water is not reused, it is necessarily eliminated by SWD wells. Of the ~5000 Class-II SWD wells currently active, ~2725 wells direct their water to the Arbuckle. In heavily drilled Arbuckle oil fields on the Central Kansas Uplift, there is some uncertainty regarding exact SWD and EOR disposal volumes. SWD, EOR, and producing wells can have their designations changed with time and there is sometimes very little difference in depth between nearby SWD and EOR wells. This invites the possibility that some disposed water may actually be recycled rather than permanently eliminated into the Arbuckle

RELATIVE VOLUMES of DISPOSAL WATER by CLASS-I and CLASS-II WELLS

Class-I wells in Kansas dispose of a relatively constant volume of water into the Arbuckle -- ~85,000,000 bbls per year (Figure 1). Over a 9-year period (2010-2018), the collective volume from 2736 Class-II Arbuckle wells (i.e., 6.428 billion bbls) was almost 8 times that of the Class-I Arbuckle wells (0.789 billion bbls; Figure 1). Furthermore, 80.5% of all Class-II disposal volume is sent into the Arbuckle, and 82.2% of all Class-I and Class-II disposal water goes into the Arbuckle.

Oil prices crashed in late 2014. Consequently, Kansas associated Class-II disposed water dropped in subsequent years (Kansas Geological Survey, 2019; Figure 1).

ANNUAL DISPOSAL VOLUMES in KANSAS CLASS-I and CLASS-II WELLS (2010-2018)

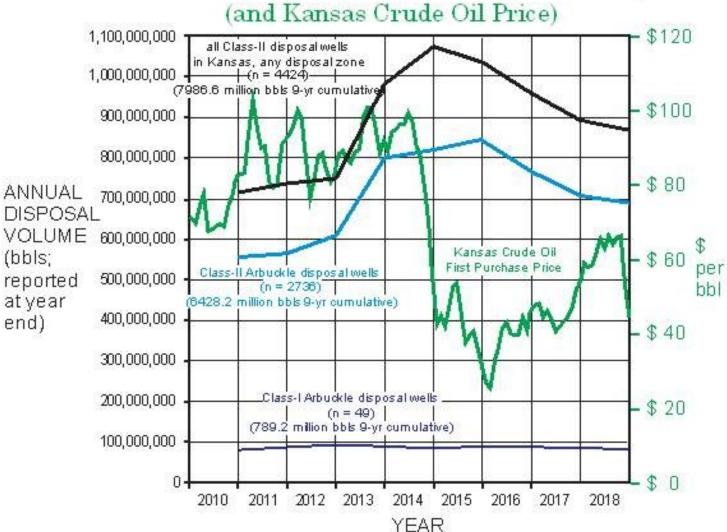


Fig. 1. Annual disposal volumes into the Arbuckle respectively by Class-I and –II wells over 9-years (2010-2018). Wells on the CKU have equivocal EOR vs. SWD designations, thus there is some uncertainty imparted to disposal volumes in this region. Kansas crude-oil prices are from the U.S. Energy Information Administration (2019).

ARBUCKLE POTENTIOMETRIC SURFACE

When a well bore is opened to a geologic formation, either by perforations or open-hole completion, formation water enters and rises up the well bore when the well is open to atmosphere. The elevation to which the water column rises and ultimately stabilizes is referred to as the "static fluid level" (SFL). SFLs in Arbuckle wells typically equilibrate below the ground surface, sometimes several hundred feet, so the unit is termed "under-pressured".

Dahlberg (1982, p. 41) defines a potentiometric surface as "an imaginary surface, the topography of which reflects the fluid potential of the formation water from place to place within a subsurface reservoir". A potentiometric surface is constructed by contouring separate data points that are, in effect, SFL elevations from individual wells. A potentiometric-surface contour map of an aquifer ostensibly defines subsurface directions of water movement, as flow will proceed from an area where the potentiometric surface is high to a nearby region where it is relatively low "down-gradient", regardless of the actual structural elevation of the aquifer in the two areas (see Dahlberg, 1982, p. 42-52).

Contouring a potentiometric-surface map is relatively straight-forward *if* the density of the water is constant. Such is the case with a freshwater aquifer. However, salinity of Arbuckle formation water varies, ranging from fresh water in southeastern Kansas (Carr and others, 1986) to saline water in central and western Kansas, with 10,000 to 60,000 parts per million total dissolved solids (ppm TDS). Southward toward Oklahoma where the Anadarko Basin deepens, Arbuckle brines can be very saline, ~250,000 to 300,000 ppm TDS. Density of basinal brine can be as high at 1.21 g/cc, or more.

The SFL for a dense brine in a 4000-ft well will lay as much as 500-600 ft lower than a freshwater SFL, even though P* in both wells could be identical, so corrections to a common density (usually 1.0 g/cc, that of fresh water) are made in some potentiometric maps (Carr and others, 1986). The application of a density correction to an SFL is elaborated upon in Newell and others (in review).

A potentiometric-surface map (Figure 2) indicates water in the Arbuckle generally moves eastward from Colorado and northeastward from Oklahoma into south-central Kansas. Fresh water moves down-gradient into southeastern Kansas from exposures in southern Missouri on the Ozark Dome. Most of the water in the Arbuckle eventually flows northeastward from eastern Kansas and then exits the state in a broad region south of Kansas City. The water in the Arbuckle presumably continues eastward and then seeps upward from subcrops beneath alluvium into the Missouri River valley.

Subtraction of the normalized Arbuckle potentiometric surface from surface elevation yields a hybrid map highlighting regions where the Arbuckle is capable of imbibing more effluent from disposal wells and other areas where additional disposal may cause problems. This map (Figure 2) is not a "depth-to-water" map *per se*. In reality, the actual SFLs for the Arbuckle over Kansas are still below ground, because the relatively high density of the formation water depresses the SFL.

A potentiometric surface at a higher elevation than that of ground level (i.e., the blue-toned regions in Figure 2) does not mean an Arbuckle disposal well in these areas is artesian. Instead, this indicates that any fresh water disposed down a well will not have a sufficient hydrostatic head to enter the formation. Water would fill to the top of the casing at the surface, and remain there. Since Class-I wells cannot be pressurized in Kansas, a Class-I disposal well in the "blue-shaded" areas in Figure 2 would not function if its effluent water was nearly fresh.

ARBUCKLE POTENTIOMETRIC SURFACE

(normalized to freshwater density)

RELATIVE TO LAND SURFACE

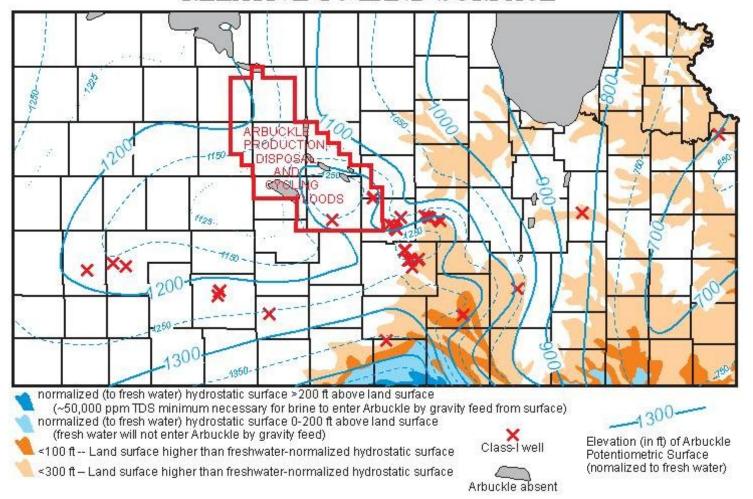


Fig. 2. Arbuckle potentiometric surface (normalized to freshwater density) relative to elevation of the land surface, for 2017. Contours are the potentiometric surface, Xs are Class-I well locations. Blue-toned areas are where SFLs (normalized to 1.0 g/cc) are higher than the land surface. In the dark-blue areas, effluent water would have to have a minimum density of ~1.035 g/cc (equivalent to ~50,000 ppm TDS) to enter the Arbuckle by gravity. Red outline is on the CKU is where EOR and SWD volumes may be unclear.

The problem of effluent not entering the Arbuckle can be solved if the hydrostatic head or the density of the water in the disposal well can be increased. In the dark-blue shaded regions in Figure 2, calculations indicate that >200 ft of hydrostatic head above the surface would be needed to force freshwater effluent into the Arbuckle. Alternately, disposal brine with at least ~50,000 ppm TDS (~1.035 g/cc) would be sufficiently dense to force entry into the Arbuckle from the surface by gravity.

Most oilfield waters from Paleozoic reservoirs in Kansas are saline brines, usually in excess of 100,000 ppm TDS (Newell and others, 2017). These brines are usually more dense than ambient brine in the underlying Arbuckle. This density difference helps force Class-II disposal water into the Arbuckle even if the water isn't pumped into the Arbuckle. However, if a Class-II well that relies on the excessive density of its brine to enter the Arbuckle ceases disposal, hypothetically the dense brine left in the well bore could eventually disperse into the disposal zone and then be replaced by less-dense formation water. A rise in the SFL would result. The danger is if this rise would be in excess of the elevation of the well head, or worse yet, if the water could enter a shallow aquifer containing potable water via abandoned and improperly plugged wells, casing leaks, or other well damage.

CHANGES IN STATIC FLUID LEVELS

Analysis of SFLs and bottom-hole pressures over time in Class-I wells reveal that the Arbuckle may not be entirely flushing away fluid introduced into it. Of the 49 Class-I Arbuckle wells in the state, all but two recorded rises in SFL since 2010. Most of the wells recording SFL rises are in southern and central Kansas, where SFLs have risen as much as 23 ft/year, although 10- to 15-ft annual rises are more common.

In western Kansas where depth-to-water in a well can be in excess of 500 ft, an annual rise of the SFL by a few feet is unremarkable. However, in wells in parts of central Kansas where current depth-to-water is <100 ft, a similar rise could cause the SFL to be at the surface within a decade or two, or even sooner. Predicting rises or falls of Arbuckle SFL is thus crucial. However, annual changes in SFLs and annual disposal volumes correspond poorly to each other, even when fluid volumes from nearby Class-I and Class-II wells are considered.

It remains to be seen whether the rate of rise in some at-risk areas will diminish or perhaps even reverse in accordance with the overall decrease in fluid volume disposed into the Arbuckle since 2015 (Figure 1). This is essentially an experiment in progress. If SFLs continue to rise though, problems may also arise.

DISCUSSION AND FUTURE IMPLICATIONS

Because most industrial facilities must plan and construct their waste-stream processes years in advance, better prediction of their disposal-well SFL behavior would be advantageous. If SFLs were to relentlessly rise, any diminished or lost capacity of the Arbuckle to take waste water may dictate closing facilities that can no longer use their Class-I wells, or abandoning economically viable oil wells dependent on nearby Class-II disposal wells. Superannuating an oilfield-related industrial facility due to Class-I waste disposal problems would obviously have an incidental adverse economic effect on oil and gas fields that feed their product to that facility.

Class-II disposal wells with deep penetration into the Arbuckle stand the best chance to supplement extant Class-I P* and SFL data to refine the SFL map and aid monitoring and forecasting. The number of wells that merit testing is considerably less than the total number of Class-II wells. For example, of 632 Class-II Arbuckle disposal wells in 10 counties in south-central Kansas, only 68 (11%) mostly or entirely penetrate the total thickness of the Arbuckle. Some are near Class-I wells, so even fewer are worth testing.

At present, any problems with fluid rise in Arbuckle disposal wells (i.e., loss of disposal capacity, subsurface contamination of shallow aquifers, surface spillage, etc.) are still hypothetical. Areas where problems may occur are only now rudimentarily identified (Figure 2), and the best solutions to any problems, should they occur, are unclear. While SFLs in Arbuckle disposal wells may decline in delayed correspondence with decreased water disposal recorded in recent years, additional data are needed to better understand the complexities of Arbuckle hydrology. Data from more users of Arbuckle pore space would lead to a better understanding of this issue and aid in the analysis of prospective solutions.

REFERENCES

- Carr, J.E., McGovern, H.E., and Gogel, T., 1986, Geohydrology and potential for fluid disposal in the Arbuckle aquifer in Kansas: United States Geological Survey, Open-File Report no. 86-491, 101 p.
- Carr, T.R., Merriam, D.F., and Bartley, J.D., 2005, Use of relational databases to evaluate regional petroleum accumulation, groundwater flow, and CO₂ sequestration in Kansas: American Association of Petroleum Geologists, Bulletin, v. 89, no. 12, p. 1607-1627.
- Dahlberg, E.C., 1982, Applied Hydrodynamics in Petroleum Exploration: Springer-Verlag, New York, 161 p.
- Earlougher, R.C., Jr., 1977, Advances in Well Test Analysis: Society of Petroleum Engineers of AIME, New York, USA, 264 p.
- Horner, D.R., 1951, Pressure build-up in Wells: Proceedings of the 3rd World Petroleum Congress, Section II, E.J. Brill, Leiden, Netherlands, p. 25-43.
- Kansas Geological Survey, 2019, Website State: http://www.kgs.ku.edu/.
- Newell, K.D., Bidgoli, T., Doveton, J.H., Whittemore, D., and Victorine, J., 2017, Water quality and flow in saltwater-containing formations in Kansas: Abstracts and Program, 2017 Governor's Water Conference, Manhattan, KS: Kansas Water Office. (https://kwo.ks.gov/docs/default-source/governor's-water-conference/2017-governor's-conference-presentations/newell---water-quality-and-flow.pdf?sfvrsn=20fe8714_2).
- Newell, K.D, Peterie, S.L., Killion, M., DeArmond, B., Ridley, C., Mandel, R., and Buchanan, R., in review, Diminishing depth-to-water in Cambrian-Ordovician Arbuckle-Group disposal wells in Kansas: Kansas Geological Survey, Current Research in Earth Sciences, online bulletin.
- Peterie, S.L., Miller, R.D., Buchanan, R., and DeArmond, B., 2018, Regional pressurization and induced seismicity in Kansas: EOS, 99, https://doi.org/10.1029/2018EO096199.
- U.S. Energy Information Administration, 2019, Kansas crude oil first purchase price: available at https://www.eia.gov/dnav/pet/hist/LeafHandler.ashx?n=pet&s=f002020 3&f=m.





It's time for



KANSAS GEOLOGICAL FOUNDATION'S

24th ANNUAL SPRING MIXER

Thursday, May 23, 2019

4:30 PM-8:00 PM

Where? Petroleum Club of Wichita

9th Floor of the Bank of **A**merica Building Broadway & Douglas

Casual Dress

Free Beer, Wine, Soda & Hors D'oeuvres until 8:00 PM

Come Join In the Fun, Food & Libations!

Everyone is welcome !!!!!

You don't have to be a member of the Foundation or the Society or even a geologist to attend!

Please join us on Thursday, May 23, 2019





We welcome sponsorships for this event Call: 316-265-8676 to donate KGF, a tax-exempt 501(c)3 organization

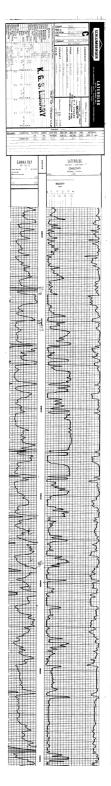
SAVE THE DATE

Rob Patton, golf committee chairman for 2019, has announced the date for this year's KGS Golf Tourney.

Monday, September 23, 2019 at Terradyne CC



The KGS Library is pleased to announce a new service



Creating
LAS files
from our logs
or yours

\$20.00 per curve!!

Quick turn-around

Send us your log file or tell us which of ours you would like converted.

316-265-8676

The Kansas Geological Society maintains its ownership and copyright when converting library log files to LAS

We Invite You To join

Kansas Geological Foundation

\$50.00 membership is tax deductible

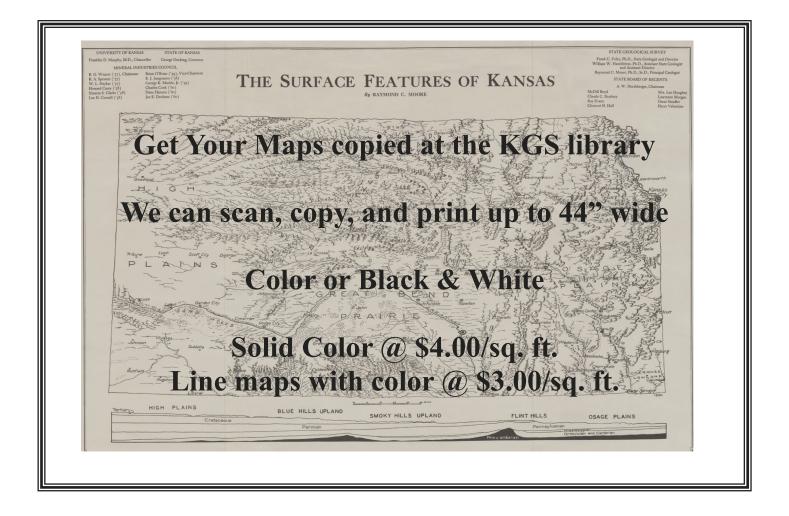
Call 316-265-8676

Or send checks to: Kansas Geological Foundation 212 N. Market, Ste. 100 Wichita. KS 67202

BULLETIN CONTENT POLICY

Effective January 1, 2018, only ads for service companies and geologists offering their services will be permitted in the KGS Bulletin. Furthermore, only content of geologic interest or official KGS functions (technical talks, annual banquet, golf tourney, picnic etc.) will be permitted in this bulletin. This policy is in keeping with maintaining a professional standard for this publication. Any interpretation of this policy rests solely with the editor of this bulletin.





Your Company

1/4 page ad

here



PROFESSIONAL DIRECTORY

Kirk Rundle

Consulting Geophysicist

3D Seismic Design, Acquisition to Processing QC., Interpretation and Analysis, Subsurface Integration 7340 W. 21st. N., Ste. 100 Wichita, Kansas 67205

Office: 316-721-1421

Fax: 316-721-1843

Email:kirk@rundlegeo.com

Covey - The Well Watchers

One Thousand Wells and Counting"

Curtis E. Covey Wellsite Petroleum Geologist

Gas Trailer Cell: 316-217-4679 Email: wellsitegeol@gmail.com

Office: 316-776-0367 6548 Bedford Circle Derby, Kansas 67037



ELI J. FELTS

316.204.5059 EJFELTS47@GMAIL.COM

- VERTICAL & HORIZONTAL WELL-SITE SUPERVISION
- PROSPECT GENERATION & EVALUATION
- WELL-LOG ANALYSIS
- DIGITAL MAPPING SERVICES & GEOLOGICAL REPORTS
- KCC & COMPLIANCE SPECIALIST
- PROFESSIONALLY INSURED

WESLEY D. HANSEN

Consulting Geologist

Well site Supervision • Geologic Studies 212 N. Market. Ste 257 Wichita, Kansas 67202 Office/Mobile: (316) 772-6188 whansen4651@sbcglobal.net 37 Continuous Years in the Kansas Oil Patch

Phil Askey, L.G.

Wellsite Geologist 913-952-2032

phil.askey55@gmail.com Experienced in:

Kansas - Colorado - Nebraska

Your business card ad Could be right here For only \$90/year

ROGER L. MARTIN

Independent Petroleum Geologist

200 E 1st St, Ste 405, Wichita, KS 67202

Cell: 316-833-2722 Office: 316-250-6970 KS Field Cell: 316-655-1227 Fax: 316-425-3829

Email: rogermartingeo@yahoo.com

ALFRED JAMES III

Petroleum Geologist

Kansas - Colorado - Utah

P.O. Box 218 Augusta, KS 67010

SIPES # 1111

Office: 316 648-2821 james.alfred21@yahoo.com

M. ((Brad))ford Rine, Geologist


Licensed, Registered, Certified

PROSPECT EVALUATION WELLSITE SUPERVISION RESERVOIR STUDIES EXPERT TESTIMONY

PROSPECT ORIGINATION DRLG/COMPL CONSULTATION PROPERTY EVALUATION **BANJO PICKER**

100 South Main Suite #415 Wichita, Kansas 67202

Email: rinemb@sbcglobal.net Office & Cell: (316) 250-5941



Alan DeGood

Kansas Licensed Geologist #330

Prospect Reviews Reserve Studies Rendition Preparation

1233 Autumn Drive Goddard, KS 67052 Phone:620-242-6301 Home:316-794-8391 Fmail: degood1@live.com

MELLAND ENGINEERING, INC.

Petroleum Engineering & Geological Consulting

James E. Melland, P.E., P.G.

President

Office: (620) 241-4621 Fax: (620) 241-2621

jamesm@mellandengineering.com www.mellandengineering.com

P.O. Box 841, McPherson, KS 67460

Your business card ad Could be right here For only \$90/year

Kansas Geological Foundation Video / DVD Collection

The KGF has an extensive collection of videos available for check-out at no charge.

Only pay for shipping back.

These are ideal for classroom or general public viewing.

See the web for titles & descriptions www.kgfoundation.org

Call 316-265-8676
Ask for Rhonda or Wes to check out videos

NOTICE!!!!! WSU GEOLOGY CLUB & Papa John's Pizza

Papa John's offered WSU student organizations an opportunity to raise monies for their organizations.

The WSU Geology Club is participating And YOU can help them!

When ordering pizza from Papa John's, Use this code: **WSU004** (those are zero's, not letter O)

With this code, the customer will receive 40% off their entire online order and WSU's AAPG Student Chapter will receive 10% of the money spent on the order.

Eating pizza tonight?
Let's help WSU Geology Club!

Monies raised will be used towards gas money to travel to local schools when they promote the geosciences to grade schools, registration costs for workshops, seminars and AAPG Student Expos, and social and academic events like an upcoming "Lunch and Learn" series next fall.

We Invite You To join

Kansas Geological Foundation

\$50.00 membership is tax deductible

Call 316-265-8676

Or send checks to: Kansas Geological Foundation 212 N. Market, Ste. 100 Wichita, KS 67202

The Following Are For Sale

Kansas Completion Cards: Several sets (call for more information)

Oklahoma Completion Cards

New Mexico Completion Cards

North Dakota Completion Cards

Utah Completion Cards

Microfiche Electric Logs Kansas Oklahoma Texas

Geological Office Furniture:

- 8-drawer completion card cabinets
- 7-drawer cabinets
- Map cabinets—metal—2 available
- Map racks—different sizes

Call: 316-265-8676 Ask for Ted



Kansas Geological Foundation

Web Site: www.kgfoundation.org

212 North Market Wichita, Kansas 67202

A not-for-profit educational and scientific corporation

GOALS:

- promote geology and earth science
- preserve geological records
- establish memorials and endowments
- support field trips and seminars
- financial aid and grants to students

PLEASE HELP SUPPORT THE FOUNDATION

Kansas Geological Foundation Services

The Kansas Geological Foundation provides the following services as a part of the organization's commitment to educate the public regarding earth science.

Speaker's Bureau

A list of speakers available to talk about various aspects of geology may be obtained by contacting Wes Hansen at the KGS Library, 265-8676. This service is free to the public.

DVD/Videotape Library

The KGF maintains a DVD & videotape library focused primarily on the various fields of earth science. These tapes may be checked out without charge by the public. To obtain a list of tapes, please contact the KGS Library, 212 N. Market, Ste. 100, Wichita, KS 67202, or call Wes Hansen at 265-8676.

The Kansas Geological Foundation was founded in March, 1989 as a not-for-profit corporation under the guidelines of section 501(c)(3) of the tax code to provide individuals and corporations the opportunity to further the science of geology. It is dedicated to providing charitable, scientific, literary and educational opportunities in the field of geology for the professional geologist as well as the general public.

KGF can receive in-kind donations through which the donor may receive a tax deduction. Of equal importance, the KGF provides the financial resources to sort, process and file this data at the KGS library. If you have a donation to make, please contact the KGF at 265-8676.

Your tax-deductible membership donation helps to defray the cost of processing donations and to support public education programs about the science of geology. Annual membership begins at \$50.00 per year. Donations of \$100.00 or more are encouraged through the following clubs:

 Century Club
 \$ 100 to \$ 499

 \$500 Club
 \$ 500 to \$ 999

 Millennium Club
 \$1000 to \$5000

 President's Club
 \$5000 and over

Kansas Geological Foundation Cornerstone

Kansas Geological Foundation News

Spring 2019 Scholarship Recipients

Ethan Reid	Ft. Hays State Univ.	Knighton Family Scholarship	\$500.00
Nicholas Thurber	Emporia State Univ.	KGF Scholarship	\$500.00
Luke Rijfkogel	Kansas State Univ.	KGF Scholarship	\$500.00
KayLeigh Rodgers	Kansas State Univ.	KGF Scholarship	\$500.00
Ganiyat Shodunke	Kansas State Univ.	KGF Scholarship	\$500.00
Rhowe Stefanski	Kansas State Univ.	KGF Scholarship	\$500.00
Breanna Waterman	Kansas State Univ.	KGF Scholarship	\$500.00
Jacob Baker	Univ. of Kansas	KGF Scholarship	\$500.00
Caroline Nazworth	Univ. of Kansas	KGF Scholarship	\$500.00
Hannah Proffitt	Univ. of Kansas	KGF Scholarship	\$500.00
Carson Rufledt	Univ. of Kansas	KGF Scholarship	\$500.00
Julie Sophis	Univ. of Kansas	KGF Scholarship	\$500.00
Guy Sturdevant	Univ. of Kansas	KGF Scholarship	\$500.00

Grant Request Recipients

No grant requests were received

The Kansas Geological Foundation Needs You!



The KGF provides the financial resources to sort, process and file, in-kind donations of geological data at the KGS library. Due in large part to the KGF this unique and rare well of information is being made available to all. Please consider telling your company management and colleagues about the benefits of a library that continues expanding in part because of the KGF.

We very much value and need your financial support.

KGF Officers and Board Members

President- Dennis Hedke Vice President - Brian Fisher Treasurer - Bryce Bidleman Secretary - Ted Jochems

Board Members

Dave Callewaert Michel Runnion
Ken Leblanc Larry Friend
Corey Baker

Scholarships - Maurice Korphage Publicity - Wes Hansen

Kansas Geological Foundation News

Students: The KGF awards scholarships each December and May. Check with your department chairs for applications. You must submit complete applications by the deadline.

Scholarship Applications for the Fall semester will be due by May 1, 2019.

Grants to help with research on Kansas related geology are also considered for aid.

If you are in the KGS Library and see Ted Jochems or any of the integrators, give any of them a great big thanks for their efforts in continuing the tedious process of examining, scanning and integrating new logs and geologist's reports etc. into our library and the WDL.

As of January 1, 2019, the Foundation has **two full time employees** working on well log integration: Helen Cruz and Shuyao Li (a.k.a. Emily) along with Ted Jochems. They work forty hours per week, with Ted Jochems putting in 20-30 hours. More than a dozen other part-time integrators have worked on the project since 2010.

Integration Update

From 01 January to 31 March of 2019, 7,665 well logs were examined by the integrators. 1,968 (25.7%) were new logs for the Walters Digital Library. 783 logs were re-scanned to replace poor existing digital images.

Over the eight year history of the integration project, 182,699 well logs have been examined. 53,751 (29.4%) were new to the WDL, with 3,679 logs re-scanned to replace poor existing images.

With Shuyao Li (Emily) and Helen Cruz becoming full time KGF employees, the estimated wages and benefits for these two ladies for 2019 is \$71,230. Ted Jochems requests that the KGF board continue to allocate \$15,000 for his services as a contractor/consultant. The total estimated cost of well log integration for 2019 is \$86, 230.

Submitted by Ted Jochems

Kansas Geological Foundation Memorials

Dam Bowles	KGS Member	Date Deceased	Memorial Established
John Brewer (10/89) 1990 (George Brace (08/89) 1990 (Robert Gebhart (11/90) 1990 (Ray Anderson, Jr. 11/90) 1990 (Ray Anderson, Jr. 11/90) 1990 (Harold McNeil (10/3) 1991 (11/90) 1991 (11/90) 1991 (11/90) 1991 (11/90) 1991 (11/90) 1991 (11/90) 1991 (11/90) 1991 (11/90) 1991 (11/90) 1991 (11/90) 1991 (11/90) 1991 (11/90) 1991 (11/90) 1991 (11/90) 1991 (11/90) 1991 (11/90) 1991 (11/90) 1991 (11/90) 1991 (11/90) 1992 (11/90) 1992 (11/90) 1992 (11/90) 1992 (11/90) 1992 (11/90) 1992 (11/90) 1993 (11/90) 1994 (11/90) 1995 (11/90) 1996 (11/90) 1996 (11/90) 1996 (11/90) 1996 (11/90) 1996 (11/90) 1998 (11/90) 1999 (11/	KGS Member	Date Deceased	Memorial Established
John Brewer (10/89) (2607ge Brace (20/889) (1990) (2607ge Brace (20/889) (2607ge Brace (
George Bruce (988) 1990 Ray Anderson, Jr. 1190 Ray Anderson, Jr. 1190 Ray Anderson, Jr. 1190 Ray Anderson, Jr. 1190 Harold McNeil (3591) 1991 Millard W. Smith (9891) 1991 Millard W. Smith (9891) 1991 M.F. Tied' Bear 1091 M.F. Tied' Bear 1093 M.F. Tied' M.F. Tied' Bear 1093 M.F. Tie	Dan Bowles	09/89	1990
Robert Gebhart 01/90 1990 Harold McNeil 03/91 1991 Harold McNeil 03/91 1991 Millard W. Smith 08/91 1991 Clinton Ingstrand 09/91 1991 M. F. "Ted" Bear 10/91 1991 James & Kathryn Gould 11/91 1991 James & Kathryn Gould 11/91 1993 Benton Brooks 00/92 1992 Robert C. Armstong 01/93 1993 Benton Brooks 09/92 1992 Robert C. Armstong 01/93 1993 Norman R. Stewart 07/93 1993 Norman R. Stewart 07/93 1993 Robert W. Watchous 12/93 1993 J. George Klein 07/94 1993 J. George Klein 01/95 1993 J. George Klein 01/95 1995 Jack J. Terbune 01/95 1995 Jack J. Terbune 01/95 1995 Jack J. Terbune 01/95 1995 <td>John Brewer</td> <td>10/89</td> <td>1990</td>	John Brewer	10/89	1990
Ray Anderson, Jr. 11/90 1990 Harold McNeil 03/91 1991 Millard W. Smith 08/91 1991 Cilcinto Fingstrand 09/91 1991 M.F. "Fled" Hear 10/91 1991 James & Kathryn Gould 11/91 1991 Ł. Gail Carpenter 06/91 1993 Beaton Brooks 09/92 1993 Robert C. Armstrong 01/93 1993 Nord C. Armstrong 01/93 1993 Nord V. Watchous 12/93 1993 Nord W. Watchous 12/93 1993 Nord W. Watchous 12/93 1993 Nord W. Watchous 12/93 1993 J. George Klein 07/94 1994 Harrold C.J. Terhune 01/95 1995 J. George Klein 07/94 1994 Harrold C.J. Terhune 01/95 1995 Oarl Todd 01/95 1995 Jeack Tell 03/95 1995 Vermon Hese 06/95 1995	George Bruce	08/89	1990
Harlold McNeil 0391 1991 Millard W. Smith 0891 1991 Clinton Engstrand 0991 1991 M.F. "Teef Bear 1091 1991 James & Kathryn Gould 11.91 1991 James & Kathryn Gould 11.91 1991 James & Kathryn Gould 11.91 1993 James Carl Carpetter 0691 1993 Benton Brooks 0692 1992 Robert C. Armstrong 01193 1993 Namer Lorenz 20293 1993 Norman R. Stewart 0793 1993 Norman R. Stewart 0793 1993 Norman R. Stewart 0793 1993 J. George Klein 0794 1994 Harold C.J. Februe 01195 1995 Carl Todd 01195 1995 Carl Todd 01195 1995 R. James Gear 05:95 1995 Vermon Hess 06:95 1995 E. K. Edmiston 06:95 1995	Robert Gebhart	01/90	1990
Millard W. Smith 0891 1991 Clinton Engstrand 0991 1991 M.F. "Ted" Bear 1091 1991 James & Kathryn Gould 11/91 1991 Le Gal Carpenter 0691 1993 Benton Brooks 0992 1992 Benton Brooks 0992 1993 Robert C. Armstrong 1193 1993 Nancy Lorenz 0293 1993 Namy Lorenz 0293 1993 Norman R. Stewart 07/93 1993 Robert W. Watchous 12/93 1993 J George Klein 07/94 1994 Hard G. J. Erbure 01/95 1995 Carl Todd 01/95 1995 Don R. Pate 01/95 1995 J Jack Ekin 07/94 1995 Vernon Hess 06/95 1995 Vernon Hess 06/95 1995 Vernon Hess 06/95 1995 Lec Comell 08/95 1995 John Graves	Ray Anderson, Jr.	11/90	1990
Clinton Engstrand 09.91 1991 James & Kathryn Gould 11.91 1991 James & Kathryn Gould 11.91 1991 Benton Brooks 09.92 1992 Robert C. Armstrong 01.93 1993 Namery Lorenz 02.93 1993 Norman R. Stewart 07.93 1993 J. George Klein 07.94 1994 Harold C.J. Terhue 01.95 1995 Carl Todd 01.95 1995 Don R. Pate 03.95 1995 R. James Gear 05.95 1995 R. James Gear 05.95 1995 Vermon Hess 06.95 1995 Le. Edmiston 06.95 1995 Jack Rim 07.95 1995 Le. Cornell 08.95 1995 John Graves 10.95 1995 <			1991
M.F. "Ted" Bear 1991 1991 1991 2 1992 1992 1993 1995 1	Millard W. Smith	08/91	1991
James & Kathryn Gould F. Gail Carpeter (6.91) Benton Brooks (9.92) Benton Brooks (9.92) Robert C. Armstrong (1.93) Norman R. Stewart (1.793) Norman R. Stewart (1.793) Norman R. Stewart (1.793) Norman R. Stewart (1.794) Norman R. Stewart (1.793) J. George Klein (1.794) Harold C.J. Terhune (1.195) Carl Todd (1.195) Don R. Pate (1.95) Carl Todd (1.195) Don R. Pate (1.95) R. James Gear (1.95) Vernon Hess (1.95) E. K. Edmiston (1.95) Jack Rine (1.795) Jack Rine (1.795) Jack Rine (1.795) Jack Rine (1.795) John Graves (1.1995) John Graves (1.1995) John Graves (1.1995) John Graves (1.1995) Heber Beardmore, Jr. Helmer "Lucky" Opfer 1.296 Raymond M. Goodin (1.197) John Goodin (1.197) John Goodin (1.197) John Graves (1.1997) Gerald J. Kathol (1.197) James D. Davies (1.198) R. Kenneth Smith (1.497) Robert L. Dilts (1.198) John Graves (1.1997) James D. Davies (1.198) Jakes (1.1997) Robert L. Dilts (1.1997) James D. Davies (1.198) James D. Davies (1.1997) James D. Davies (1.1998) James D. Davies (1.1998) James D. Davies (1.1998) James D. Davies (1.1997) James D. Davies (1.1997) James D. Davies (1.1997) James D. Davies (1.1998) James D. Davies (1.1998) James D. Davies (1.1997) James D. Davies James D. James D. Davies James D. Davies James D. James D. Davies James D. James D. Davies James D.			
E. Gail Carpenfer 06:91 1993 1993 1992 1992 1992 1993 1994 1995 19			
Benton Brooks 09/92 1992 1992 1993 1994 1994 1994 1994 1994 1994 1994 1995			
Robert C. Armstrong 01/93 1993 Nancy Lorenz 02/93 1993 Norman R. Stewart 07/93 1993 Robert W. Watchous 12/93 1993 J. George Kleim 07/94 1994 Harold C.J. Terhune 01/95 1995 Carl Todd 01/95 1995 Don R. Pate 03/95 1995 R. James Gear 05/95 1995 Vernon Hess 06/95 1995 Vernon Hess 06/95 1995 Le Comell 08/95 1995 Jack Rine 07/95 1995 Lee Cornell 08/95 1995 Wilson Rains 10/95 1996 Elmer *Lucky* Opler 12/96 1996 Elmer *Lucky* Opler 12/96 1996 Raymond M. Goodin </td <td></td> <td></td> <td></td>			
Nancy Lorenz 02/93 1993 Norman R. Stewart 07/93 1993 Robert W. Watchous 12/93 1993 J. George Klein 07/94 1994 Harold C.J. Terlune 01/95 1995 Carl Todd 01/95 1995 Don R. Pate 03/95 1995 R. James Gear 05/95 1995 Vernon Hess 06/95 1995 E. K. Edmiston 06/95 1995 Jack Rine 07/95 1995 Lee Cornell 08/95 1995 John Graves 10/95 1995 Wilson Rains 10/95 1995 Heber Beardmore, Jr. 09/96 1996 Flemer Luckyl Opfer 12/96 1996 Flemer Luckyl Opfer 12/96 1996 Flemer Luckyl Opfer 12/96 1997 James D. Davies 08/88 1997 R. Kenneth Smith 04/97 1997 James D. Davies 08/88 1997			
Nomian R Stewart Robert W. Watchous 12.93 1. George Klein 07.94 1994 1994 1994 1995 1. George Klein 07.94 1995 1995 1995 1995 1995 1995 1995 19			
Robert W Watchous 12/93 1993 J. George Klein 07/94 1994 Harold C.J. Terhune 01/95 1995 Carl Todd 01/95 1995 Don R. Pate 03/95 1995 R. James Gear 05/95 1995 Vernon Hess 06/95 1995 E. K. Edmiston 06/95 1995 Jack Rine 07/95 1995 Lee Cornell 08/95 1995 John Graves 10/95 1995 Wilson Rains 10/95 1995 Heber Beardmore, Jr. 1996 1996 Elmer "Lucky" Opfer 12/96 1996 Raymond M. Goodin 01/97 1997 Donald F. Moore 10/92 1997 Gerald J. Kathol 03/97 1997 James D. Davies 08/88 1997 R. Kenneth Smith 04/97 1997 Robert L. Dilts 05/97 1997 Delmer L. Powers 06/72 1997 G			
J. George Klein 07/94 1994 Harold C.J. Terhune 01/95 1996 1996 1996 1996 1996 1996 1996 1996 1996 1996 1996 1996 1997			
Harold C.J. Terhune			
Carl Todd 01/95 1995 Don R. Pate 03/95 1995 R. James Gear 05/95 1995 Vernon Hess 06/95 1995 E. K. Edmiston 06/95 1995 Jack Rine 07/95 1995 Lee Cornell 08/95 1995 John Graves 10/95 1995 Wilson Rains 10/95 1995 Heber Beardmore, Jr. 09/96 1996 Elmer "Lucky" Opfer 12/96 1996 Raymond M. Goodin 01/97 1997 Donald F. Moore 10/92 1997 Gerald J. Kathol 03/97 1997 James D. Davies 08/88 1997 R. Kenneth Smith 04/97 1997 Robert L. Dilts 05/97 1997 Gene Falkowski 11/97 1997 Gene Falkowski 11/97 1997 Gene Falkowski 11/97 1998 Bus Woods 01/98 1998 Bus Woods			
Don R. Pate 03/95 1995 R. James Gear 05/95 1995 Vernon Hess 06/95 1995 E. K. Edmiston 06/95 1995 Jack Rine 07/95 1995 Lee Cornell 08/95 1995 John Graves 10/95 1995 Wilson Rains 10/95 1995 Heber Beardmore, Jr. 09/96 1996 Elmer "Lucky" Opfer 12/96 1996 Raymond M. Goodin 01/97 1997 Donald F. Moore 10/92 1997 Gerald J. Kathol 03/97 1997 James D. Davies 08/88 1997 R. Kenneth Smith 04/97 1997 Robert L. Dills 04/97 1997 Delmer L. Powers 06/72 1997 Gene Falkowski 11/97 1997 Arthur (Bill) Jacques 01/98 1998 Bus Woods 01/98 1998 Stephen Powell 04/98 1998 St			
R. James Gear Vernon Hess 06/95 1995 E. K. Edmiston 06/95 1995 Jack Rine 07/95 Lee Cornell 08/95 John Graves 10/95 John Graves 10/95 Wilson Rains 10/95 Heber Beardmore, Jr. 09/96 Elmer "Lucky" Opfer Raymond M. Goodin 01/97 Jonald F. Moore 10/92 Gerald J. Kathol 03/97 James D. Davies 08/88 1997 R. Kenneth Smith 04/97 Robert L. Dits 05/97 Delmer L. Powers 06/72 Gene Falkowski 11/97 Arthur (Bill) Jacques Bus Woods 11/98 Frank M. Brooks 03/98 Robert F. Walters 1998 Robert F. Walters 1998 William G. Iversen 04/98 Denale Jirrels 05/98 William G. Iversen 06/98 Donald E. Rakaskas 01/99 Delmed D. Device 05/98 William G. Iversen 06/98 Donald E. Rakaskas 01/99 U. W. "Brick" Wakefield 03/99 U. W. "Brick" Wakefield 03/90 U. 2000 Uarner E. Tomlinson 01/00 Dames A. Morris 01/00 Document A. Morris			
Vernon Hess 06/95 1995 E. K. Edmiston 06/95 1995 Jack Rine 07/95 1995 Lec Cornell 08/95 1995 Lohn Graves 10/95 1995 Wilson Rains 10/95 1995 Heber Beardmore, Jr. 09/96 1996 Elmer "Lucky" Opfer 12/96 1996 Raymond M. Goodin 01/97 1997 Donald F. Moore 10/92 1997 Gerald J. Kathol 03/97 1997 James D. Davies 08/88 1997 R. Kenneth Smith 04/97 1997 Robert L. Dilts 05/97 1997 Robert L. Dilts 05/97 1997 Robert L. Bolis 05/97 1997 Arhur (Bill) Jacques 01/98 1998 Bus Woods 01/98 1998 Brank M. Brooks 03/98 1998 Robert F. Walters 04/98 1998 Stephen Powell 04/98 1998			
E. K. Edmiston			
Jack Rine 07/95 1995 Lee Cornell 08/95 1995 John Graves 10/95 1995 Wilson Rains 10/95 1995 Heber Beardmore, Jr. 09/96 1996 Elmer "Lucky" Opfer 12/96 1996 Raymond M. Goodin 01/97 1997 Donald F. Moore 10/92 1997 Gerald J. Kathol 03/97 1997 James D. Davies 08/88 1997 R. Kenneth Smith 04/97 1997 R. Kenneth Smith 04/97 1997 Robert L. Dilts 05/97 1997 Gene Falkowski 11/97 1997 Gene Falkowski 11/97 1997 Arthur (Bill) Jacques 01/98 1998 Bus Woods 01/98 1998 Frank M. Brooks 03/98 1998 Robert F. Walters 04/98 1998 Stephen Powell 04/98 1998 Deane Jirrels 05/98 1998			
Lee Cornell 08/95 1995 John Graves 10/95 1995 Wilson Rains 10/95 1995 Heber Beardmore, Jr. 09/96 1996 Elmer "Lucky" Opfer 12/96 1996 Raymond M. Goodin 01/97 1997 Donald F. Moore 10/92 1997 Gerald J. Kathol 03/97 1997 James D. Davies 08/88 1997 R. Kenneth Smith 04/97 1997 Robert L. Dilts 05/97 1997 Delmer L. Powers 06/72 1997 Gene Falkowski 11/97 1997 Arthur (Bill) Jacques 01/98 1998 Bus Woods 01/98 1998 Bus Woods 01/98 1998 Frank M. Brooks 03/98 1998 Robert F. Walters 04/98 1998 Stephen Powell 04/98 1998 Dean Jirrels 05/98 1998 William G. Iversen 07/98 1998			
John Graves 10/95 1995 Wilson Rains 10/95 1995 Heber Beardmore, Jr. 09/96 1996 Elmer "Lucky" Opfer 12/96 1996 Raymond M. Goodin 01/97 1997 Donald F. Moore 10/92 1997 Gerald J. Kathol 03/97 1997 James D. Davies 08/88 1997 R. Kenneth Smith 04/97 1997 Robert L. Dilts 05/97 1997 Gene Falkowski 11/97 1997 Arthur (Bill) Jacques 01/98 1998 Bus Woods 01/98 1998 Brank M. Brooks 03/98 1998 Robert F. Walters 04/98 1998 Stephen Powell 04/98 1998 Deane Jirrels 05/98 1998 William G. Iversen 07/98 1998 Walterous 08/98 1998 War "Bill" Murfin 09/98 1998 Donald L. Hellar 11/98 1998			
Wilson Rains 10/95 1995 Heber Beardmore, Jr. 09/96 1996 Elmer "Lucky" Opfer 12/96 1996 Raymond M. Goodin 01/97 1997 Donald F. Moore 10/92 1997 Gerald J. Kathol 03/97 1997 James D. Davies 08/88 1997 R. Kenneth Smith 04/97 1997 Robert L. Dilts 05/97 1997 Delmer L. Powers 06/72 1997 Gene Falkowski 11/97 1997 Arhur (Bill) Jacques 01/98 1998 Bus Woods 01/98 1998 Frank M. Brooks 03/98 1998 Robert F. Walters 04/98 1998 Stephen Powell 04/98 1998 Deane Jirrels 05/98 1998 William G. Iversen 07/98 1998 Ann E. Watchous 08/98 1998 W.R. "Bill" Murfin 09/98 1998 Donald L. Hellar 11/98 1998 Donald E. Watendamp 02/99 1999			
Heber Beardmore, Jr. 09/96 1996 1996 1996 1806 1996 1996 1996 1807 1998 1999 1999			
Elmer "Lucky" Opfer Raymond M. Goodin 01/97 1997 Donald F. Moore 10/92 Gerald J. Kathol 03/97 James D. Davies 08/88 1997 R. Kenneth Smith 04/97 Robert L. Dilts 05/97 Delmer L. Powers 06/72 Gene Falkowski 11/97 Arthur (Bill) Jacques 01/98 Bus Woods 01/98 Bus Woods 01/98 Robert F. Walters 04/98 Robert F. Walters 04/98 Stephen Powell 04/98 Deane Jirrels 05/98 William G. Iversen 07/98 W. R. "Bill" Murfin 09/98 Donald L. Hellar 11/98 Joseph E. Rakaskas 01/99 Robert and Betty Glover 10/96 Howard E. Schwerdtfeger 11/98 W. W. "Brick" Wakefield 03/99 V. Richard Hoover 01/00 Warren E. Tomlinson 01/00 Eric H. Jager 03/00 I 1997 1997 1997 1997 1997 1997 1998 1998			
Raymond M. Goodin 01/97 1997 Donald F. Moore 10/92 1997 Gerald J. Kathol 03/97 1997 James D. Davies 08/88 1997 R. Kenneth Smith 04/97 1997 Robert L. Dilts 05/97 1997 Delmer L. Powers 06/72 1997 Gene Falkowski 11/97 1997 Arthur (Bill) Jacques 01/98 1998 Bus Woods 01/98 1998 Frank M. Brooks 03/98 1998 Robert F. Walters 04/98 1998 Stephen Powell 04/98 1998 Deane Jirrels 05/98 1998 William G. Iversen 07/98 1998 Ann E. Watchous 08/98 1998 W. R. "Bill" Murfin 09/98 1998 Donald L. Hellar 11/98 1998 Joseph E. Rakaskas 01/99 1999 Charles W. Steincamp 02/99 1999 Robert and Betty Glover 10/96 1998 Howard E. Schwerdffeger 11/98 1999 <td></td> <td></td> <td></td>			
Donald F. Moore 10/92 1997 Gerald J. Kathol 03/97 1997 James D. Davies 08/88 1997 R. Kenneth Smith 04/97 1997 Robert L. Dits 05/97 1997 Delmer L. Powers 06/72 1997 Gene Falkowski 11/97 1997 Arthur (Bill) Jacques 01/98 1998 Bus Woods 01/98 1998 Frank M. Brooks 03/98 1998 Robert F. Walters 04/98 1998 Stephen Powell 04/98 1998 Deane Jirrels 05/98 1998 William G. Iversen 07/98 1998 Ann E. Watchous 08/98 1998 W.R. "Bill" Murfin 09/98 1998 Donald L. Hellar 11/98 1998 Joseph E. Rakaskas 01/99 1999 Charles W. Steincamp 02/99 1999 Robert and Betty Glover 10/96 1998 Howard E. Schwerdtfeger 11/98			
Gerald J. Kathol 03/97 1997 James D. Davies 08/88 1997 R. Kenneth Smith 04/97 1997 Robert L. Dilts 05/97 1997 Delmer L. Powers 06/72 1997 Gene Falkowski 11/97 1997 Arthur (Bill) Jacques 01/98 1998 Bus Woods 01/98 1998 Frank M. Brooks 03/98 1998 Robert F. Walters 04/98 1998 Stephen Powell 04/98 1998 Deane Jirrels 05/98 1998 William G. Iversen 07/98 1998 Ann E. Watchous 08/98 1998 W.R. "Bill" Murfin 09/98 1998 Joseph E. Rakaskas 01/99 1998 Charles W. Steincamp 02/99 1999 Charles W. Steincamp 02/99 1999 Howard E. Schwerdtfeger 11/98 1998 Howard E. Schwerdtfeger 11/98 1999 W. W. "Brick" Wakefield 03/99 1999 V. Richard Hoover 01/00 2000 Varren E. Tomlinson 01/00 2000 Eric H. Jager 03/00 2000			
James D. Davies 08/88 1997 R. Kenneth Smith 04/97 1997 Robert L. Dilts 05/97 1997 Delmer L. Powers 06/72 1997 Gene Falkowski 11/97 1997 Arthur (Bill) Jacques 01/98 1998 Bus Woods 01/98 1998 Frank M. Brooks 03/98 1998 Robert F. Walters 04/98 1998 Stephen Powell 04/98 1998 Deane Jirrels 05/98 1998 William G. Iversen 07/98 1998 Ann E. Watchous 08/98 1998 W.R. "Bill" Murfin 09/98 1998 Donald L. Hellar 11/98 1998 Joseph E. Rakaskas 01/99 1999 Charles W. Steincamp 02/99 1999 Robert and Betty Glover 10/96 1998 Howard E. Schwerdtfeger 11/98 1999 W. W. "Brick" Wakefield 03/99 1999 V. Richard Hoover 01/00 2000 Varren E. Tomlinson 01/00 2000 <td></td> <td></td> <td></td>			
R. Kenneth Smith 04/97 1997 Robert L. Dilts 05/97 1997 Delmer L. Powers 06/72 1997 Gene Falkowski 11/97 1997 Arthur (Bill) Jacques 01/98 1998 Bus Woods 01/98 1998 Frank M. Brooks 03/98 1998 Robert F. Walters 04/98 1998 Stephen Powell 04/98 1998 Deane Jirrels 05/98 1998 William G. Iversen 07/98 1998 Ann E. Watchous 08/98 1998 W.R. "Bill" Murfin 09/98 1998 Donald L. Hellar 11/98 1998 Joseph E. Rakaskas 01/99 1999 Charles W. Steincamp 02/99 1999 Robert and Betty Glover 10/96 1998 Howard E. Schwerdtfeger 11/98 1999 W. W. "Brick" Wakefield 03/99 1999 V. Richard Hoover 01/00 2000 Warren E. Tomlinson 01/00 2000 Eric H. Jager 03/00 2000			
Robert L. Dilts 05/97 1997 Delmer L. Powers 06/72 1997 Gene Falkowski 11/97 1997 Arthur (Bill) Jacques 01/98 1998 Bus Woods 01/98 1998 Bus Woods 01/98 1998 Frank M. Brooks 03/98 1998 Robert F. Walters 04/98 1998 Stephen Powell 04/98 1998 Deane Jirrels 05/98 1998 William G. Iversen 07/98 1998 Ann E. Watchous 08/98 1998 W.R. "Bill" Murfin 09/98 1998 Donald L. Hellar 11/98 1998 Joseph E. Rakaskas 01/99 1999 Charles W. Steincamp 02/99 1999 Robert and Betty Glover 10/96 1998 Howard E. Schwerdtfeger 11/98 1999 W. W. "Brick" Wakefield 03/99 1999 V. Richard Hoover 01/00 2000 Warren E. Tomlinson 01/00			
Delmer L. Powers 06/72 Gene Falkowski 11/97 Arthur (Bill) Jacques 01/98 Bus Woods 01/98 Frank M. Brooks 03/98 Robert F. Walters 04/98 Stephen Powell 04/98 Deane Jirrels 05/98 William G. Iversen 07/98 Ann E. Watchous 08/98 W.R. "Bill" Murfin 09/98 Donald L. Hellar 11/98 Joseph E. Rakaskas 01/99 Charles W. Steincamp 02/99 Robert and Betty Glover 10/96 Howard E. Schwerdtfeger 11/98 Howard E. Schwerdtfeger 11/98 W. W. "Brick" Wakefield 03/99 V. Richard Hoover 01/00 Warren E. Tomlinson 01/00 James A. Morris 01/00 Eric H. Jager 03/00			
Gene Falkowski 11/97 1997 Arthur (Bill) Jacques 01/98 1998 Bus Woods 01/98 1998 Frank M. Brooks 03/98 1998 Robert F. Walters 04/98 1998 Stephen Powell 04/98 1998 Deane Jirrels 05/98 1998 William G. Iversen 07/98 1998 Ann E. Watchous 08/98 1998 W.R. "Bill" Murfin 09/98 1998 Donald L. Hellar 11/98 1998 Joseph E. Rakaskas 01/99 1999 Charles W. Steincamp 02/99 1999 Robert and Betty Glover 10/96 1998 Howard E. Schwerdtfeger 11/98 1999 W. W. "Brick" Wakefield 03/99 1999 V. Richard Hoover 01/00 2000 Warren E. Tomlinson 01/00 2000 James A. Morris 01/00 2000 Eric H. Jager 03/00 2000			
Arthur (Bill) Jacques 01/98 1998 Bus Woods 01/98 1998 Frank M. Brooks 03/98 1998 Robert F. Walters 04/98 1998 Stephen Powell 04/98 1998 Deane Jirrels 05/98 1998 William G. Iversen 07/98 1998 Ann E. Watchous 08/98 1998 W.R. "Bill" Murfin 09/98 1998 Donald L. Hellar 11/98 1998 Joseph E. Rakaskas 01/99 1999 Charles W. Steincamp 02/99 1999 Robert and Betty Glover 10/96 1998 Howard E. Schwerdtfeger 11/98 1999 W. W. "Brick" Wakefield 03/99 1999 W. Richard Hoover 01/00 2000 Warren E. Tomlinson 01/00 2000 James A. Morris 01/00 2000 Eric H. Jager 03/00 2000			
Bus Woods 01/98 1998 Frank M. Brooks 03/98 1998 Robert F. Walters 04/98 1998 Stephen Powell 04/98 1998 Deane Jirrels 05/98 1998 William G. Iversen 07/98 1998 Ann E. Watchous 08/98 1998 W.R. "Bill" Murfin 09/98 1998 Donald L. Hellar 11/98 1998 Joseph E. Rakaskas 01/99 1999 Charles W. Steincamp 02/99 1999 Robert and Betty Glover 10/96 1998 Howard E. Schwerdtfeger 11/98 1999 W. W. "Brick" Wakefield 03/99 1999 V. Richard Hoover 01/00 2000 Warren E. Tomlinson 01/00 2000 James A. Morris 01/00 2000 Eric H. Jager 03/00 2000			
Frank M. Brooks 03/98 1998 Robert F. Walters 04/98 1998 Stephen Powell 04/98 1998 Deane Jirrels 05/98 1998 William G. Iversen 07/98 1998 Ann E. Watchous 08/98 1998 W.R. "Bill" Murfin 09/98 1998 Donald L. Hellar 11/98 1998 Joseph E. Rakaskas 01/99 1999 Charles W. Steincamp 02/99 1999 Robert and Betty Glover 10/96 1998 Howard E. Schwerdtfeger 11/98 1999 W. W. "Brick" Wakefield 03/99 1999 V. Richard Hoover 01/00 2000 Warren E. Tomlinson 01/00 2000 James A. Morris 01/00 2000 Eric H. Jager 03/00 2000			
Robert F. Walters 04/98 1998 Stephen Powell 04/98 1998 Deane Jirrels 05/98 1998 William G. Iversen 07/98 1998 Ann E. Watchous 08/98 1998 W.R. "Bill" Murfin 09/98 1998 Donald L. Hellar 11/98 1998 Joseph E. Rakaskas 01/99 1999 Charles W. Steincamp 02/99 1999 Robert and Betty Glover 10/96 1998 Howard E. Schwerdtfeger 11/98 1999 W. W. "Brick" Wakefield 03/99 1999 V. Richard Hoover 01/00 2000 Warren E. Tomlinson 01/00 2000 James A. Morris 01/00 2000 Eric H. Jager 03/00 2000			
Stephen Powell 04/98 1998 Deane Jirrels 05/98 1998 William G. Iversen 07/98 1998 Ann E. Watchous 08/98 1998 W.R. "Bill" Murfin 09/98 1998 Donald L. Hellar 11/98 1998 Joseph E. Rakaskas 01/99 1999 Charles W. Steincamp 02/99 1999 Robert and Betty Glover 10/96 1998 Howard E. Schwerdtfeger 11/98 1999 W. W. "Brick" Wakefield 03/99 1999 V. Richard Hoover 01/00 2000 Warren E. Tomlinson 01/00 2000 James A. Morris 01/00 2000 Eric H. Jager 03/00 2000			
Deane Jirrels 05/98 1998 William G. Iversen 07/98 1998 Ann E. Watchous 08/98 1998 W.R. "Bill" Murfin 09/98 1998 Donald L. Hellar 11/98 1998 Joseph E. Rakaskas 01/99 1999 Charles W. Steincamp 02/99 1999 Robert and Betty Glover 10/96 1998 Howard E. Schwerdtfeger 11/98 1999 W. W. "Brick" Wakefield 03/99 1999 V. Richard Hoover 01/00 2000 Warren E. Tomlinson 01/00 2000 James A. Morris 01/00 2000 Eric H. Jager 03/00 2000			
William G. Iversen 07/98 1998 Ann E. Watchous 08/98 1998 W.R. "Bill" Murfin 09/98 1998 Donald L. Hellar 11/98 1998 Joseph E. Rakaskas 01/99 1999 Charles W. Steincamp 02/99 1999 Robert and Betty Glover 10/96 1998 Howard E. Schwerdtfeger 11/98 1999 W. W. "Brick" Wakefield 03/99 1999 V. Richard Hoover 01/00 2000 Warren E. Tomlinson 01/00 2000 James A. Morris 01/00 2000 Eric H. Jager 03/00 2000	•		
Ann E. Watchous 08/98 1998 W.R. "Bill" Murfin 09/98 1998 Donald L. Hellar 11/98 1998 Joseph E. Rakaskas 01/99 1999 Charles W. Steincamp 02/99 1999 Robert and Betty Glover 10/96 1998 Howard E. Schwerdtfeger 11/98 1999 W. W. "Brick" Wakefield 03/99 1999 V. Richard Hoover 01/00 2000 Warren E. Tomlinson 01/00 2000 James A. Morris 01/00 2000 Eric H. Jager 03/00 2000			
W.R. "Bill" Murfin 09/98 1998 Donald L. Hellar 11/98 1998 Joseph E. Rakaskas 01/99 1999 Charles W. Steincamp 02/99 1999 Robert and Betty Glover 10/96 1998 Howard E. Schwerdtfeger 11/98 1999 W. W. "Brick" Wakefield 03/99 1999 V. Richard Hoover 01/00 2000 Warren E. Tomlinson 01/00 2000 James A. Morris 01/00 2000 Eric H. Jager 03/00 2000			
Donald L. Hellar 11/98 1998 Joseph E. Rakaskas 01/99 1999 Charles W. Steincamp 02/99 1999 Robert and Betty Glover 10/96 1998 Howard E. Schwerdtfeger 11/98 1999 W. W. "Brick" Wakefield 03/99 1999 V. Richard Hoover 01/00 2000 Warren E. Tomlinson 01/00 2000 James A. Morris 01/00 2000 Eric H. Jager 03/00 2000			
Joseph E. Rakaskas 01/99 1999 Charles W. Steincamp 02/99 1999 Robert and Betty Glover 10/96 1998 Howard E. Schwerdtfeger 11/98 1999 W. W. "Brick" Wakefield 03/99 1999 V. Richard Hoover 01/00 2000 Warren E. Tomlinson 01/00 2000 James A. Morris 01/00 2000 Eric H. Jager 03/00 2000			
Charles W. Steincamp 02/99 1999 Robert and Betty Glover 10/96 1998 Howard E. Schwerdtfeger 11/98 1999 W. W. "Brick" Wakefield 03/99 1999 V. Richard Hoover 01/00 2000 Warren E. Tomlinson 01/00 2000 James A. Morris 01/00 2000 Eric H. Jager 03/00 2000			
Robert and Betty Glover 10/96 1998 Howard E. Schwerdtfeger 11/98 1999 W. W. "Brick" Wakefield 03/99 1999 V. Richard Hoover 01/00 2000 Warren E. Tomlinson 01/00 2000 James A. Morris 01/00 2000 Eric H. Jager 03/00 2000			
Howard E. Schwerdtfeger 11/98 1999 W. W. "Brick" Wakefield 03/99 1999 V. Richard Hoover 01/00 2000 Warren E. Tomlinson 01/00 2000 James A. Morris 01/00 2000 Eric H. Jager 03/00 2000			
W. W. "Brick" Wakefield 03/99 1999 V. Richard Hoover 01/00 2000 Warren E. Tomlinson 01/00 2000 James A. Morris 01/00 2000 Eric H. Jager 03/00 2000			
V. Richard Hoover 01/00 2000 Warren E. Tomlinson 01/00 2000 James A. Morris 01/00 2000 Eric H. Jager 03/00 2000			
Warren E. Tomlinson 01/00 2000 James A. Morris 01/00 2000 Eric H. Jager 03/00 2000			
James A. Morris 01/00 2000 Eric H. Jager 03/00 2000			
Eric H. Jager 03/00 2000			
	Eric H. Jager	03/00	
	Kenneth W. Johnson	03/00	2000

Kansas Geological Foundation Memorials

Memorial Established

Date Deceased

KGS Member

Dean C. Schaake	03/00	2000
Fred S. Lillibridge	05/00	2000
Jerry A. Langrehr	07/00	2000
Clark A. Roach	07/00	2000
Floyd W. "Bud" Mallonee	10/00	2000
Ralph W. Ruuwe	09/00	2000
Robert L. Slamal	02/01	2001
Jerold E. Jesperson	06/01	2001
William A. Sladek	06/01	2001
Harlan B. Dixon	06/01	2001
Edward B. Donnelly	08/01	2001
Richard P. Nixon	02/02	2002
Robert W. Frensley	12/01	2002
Gerald W. Zorger	01/02	2002
Don L. Calvin	03/02	2002
Claud Sheats	02/02	2002
Merle Britting	2002	2002
Harold Trapp	11/02	2002
Donald M. Brown	11/02	2003
Elwyn Nagel	03/03	2003
Robert Noll	09/03	2003
Benny Singleton	09/03 2003	2003 2003
Jay Dirks J. Mark Richardson	02/04	2003
John "Jack" Barwick	02/04	2004
Richard Roby	03/04	2004
Ruth Bell Steinberg	2004	2004
Gordon Keen	03/04	2004
Lloyd Tarrant	05/04	2004
Robert J. "Rob" Dietterich	08/96	2004
Mervyn Mace	12/04	2004
Donald Hoy Smith	04/05	2005
Richard M. Foley	06/05	2005
Wayne Brinegar	06/05	2005
Charles B. Moore	09/96	2005
Jack Heathman	05/06	2006
Charles Kaiser	09/06	2006
Rod Sweetman	08/06	2006
Karl Becker	10/06	2006
Frank Hamlin	10/06	2006
Marvin Douglas	12/06	2006
Robert W. Hammond	04/07	2007
Eldon Frazey	04/07	2007
Pete Amstutz	05/07	2007
Charles Spradlin	05/07	2007
Donald R. "Bob" Douglass	09/07	2007
Vincent Hiebsch	11/07	2007
Glen C. Thrasher	03/08	2008
Peg Walters Theodore "Ted" Sandbarg	06/08	2008
Theodore "Ted" Sandberg James Ralstin	07/08 11/08	2008 2008
Earl Brandt	04/09	2008
Walter DeLozier	05/09	2009
Don D. Strong	1/10	2009
John Stone	02/10	2010
voin brone	V2, 10	2010

Kansas Geological Foundation Memorials

KGS Member	Date Deceased	Memorial Established
Craig Caulk	03/10	2010
Joseph E. Moreland, Jr.	03/10	2010
Gene Garmon	03/10	2010
James F. Dilts	05/10	2010
Jerry Pike	05/10	2010
Donald Hollar	06/10	2010
Delbert Costa	08/10	2010
John Tanner	08/10	2010
William (Bill) Owen	09/10	2010
Harold (Hal) Brown	10/10	2010
Edmund G. Lorenz	11/10	2010
Thomas E. Black	05/11	2011
Wayne E. Walcher	07/11	2011
Henry F. Filson	07/11	2011
Thomas Ray	07/11	2011
Edgar E. Smith	09/11	2012
Marilyn Messinger	06/13	2013
Micheal Mitchell	09/13	2013
Orvie Howell	11/13	2013
James Thompson	11/13	2013
Dick Rowland	09/13	2014
Robbie Thompson	12/13	2014
Kris Kennedy	04/14	2015
Annette Hedke	02/15	2015
James Devlin	04/15	2015
Robert Gensch	09/15	2015
Jerald Rains	05/16	2016
Max Houston	05/16	2016
Robert "Gus" Messinger	01/17	2017
Jimmy Wayne Gowens	04/17	2017
Walter H. Martz Jr.	01/18	2018
Gary Sandlin	01/17	2018
Douglas McGinness	12/16	2018
Allen Siemens	06/18	2018
Ernest R. "Ernie" Morrison	09/18	2018
E. G. "Elbie" McNeil	12/18	2018

The costs for printing and mailing the bulletin far exceed the ad revenue. Advertising revenue received in 2018 totaled \$ 3,590.00. Printing and postage costs for 2018 totaled \$13,605.48. A shortfall of \$10,015.48. Currently, one can view the bulletin online from the Kansas Geological Society website and print from one's own computer. Discussion with the KGS Board leaned toward going totally digital, although no official motion was made or vote taken.



12 Drilling Rigs
To depth of 8,500 ft.



WESTERN KANSAS
SOUTHERN NEBRASKA
EASTERN COLORADO


For contract information contact:

Will Murfin

Drilling Manager

316-258-8888 (Direct) 316-267-3241 (Main)

250 N. Water, Ste. 300 Wichita, KS 67202





2D & 3D Vibroseis Acquisition
ARAM*AIRES Seismic Recording System

1600 Broadway, Suite 1660 • Denver, CO 80202-4915 (303) 592-5220 • info@lockhartgeo.com for complete information go to: www.lockhartgeo.com

Your Company

1/4 page ad

here

AAPG Needs You! Professional geoscientists, share your world!

The Mid Continent Section has 17 AAPG Student Chapters, but only 3 Visiting Geoscientists...which makes it almost impossible to have a professional geoscientist visit to each school at least once a year or even once every two years. The aim of AAPG's program is to give students a flavor of a professional life in energy resources. It also hopes to encourage dialog between industry and academia.

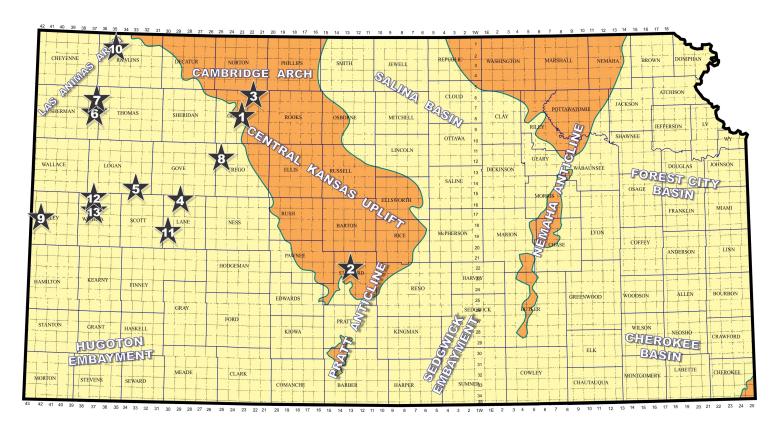
To be a Visiting Geoscientist bearing the AAPG flag, you are asked to have at least 5 years of experience and make at least one visit per year to a university. It can be a school with an AAPG Student Chapter, or a college/university without one. Your choice.

The Mid Continent schools with Student Chapters are: Missouri University, Fort Hays State University, Iowa State University, Kansas State University, Missouri State University, University of Nebraska, Northwest Missouri State University, Oklahoma State University, University of Oklahoma, University of Arkansas, University of Iowa, University of Kansas, University of Missouri, Columbia University of Tulsa and Wichita State University.

Contact Robbie Gries, co-Chair VGP committee, Denver, if you are interested in learning more. rrgries@aol.com

Exploration Highlights

By John H. Morrison, III Independent Oil & Gas



Map courtesy of Marc Summervill

- 1.) Canyon Operating LLC, Loveland (CO), has discovered new Lansing Kansas City oil reserves with the successful completion of the #25-1 B Bar B in Graham County. The wildcat well was drilled to a total depth of 3820 ft at drill site located in the SE/4 of section 25- T8s- R23W, about 2.5 miles south of the town of Hill City, Kansas. Completion details remain confidential. The new find lies nearly one mile south of the Hill City Field (1958, LKC oil) which produced a little over 8000 bbls of oil. Canyon's new field has been named Hill City South. (API 15-065-24158)
- **2.) JEL Resources LLC**, Aurora (CO), has completed its #1-8 Lyda Rutti as new pool discovery in Stafford County. The new oil discovery lies less than one mile southwest of known production in the Besthorn Southwest Field (1971, Simpson oil), nearly 2 miles south of the town of Seward, Kansas. The Rutti well, spotted in the SW/4 of section 8- T22s- R13W, is producing an undisclosed amount of crude oil from the Viola formation. Discovery Drilling tools bottomed the well at a total depth of 3900 ft. The new field has been named Diamond South. (API 15-185-24040)
- 3.) Ainsworth Operating Company, Salem (OR), is producing an unknown amount of crude oil from the Lansing Kansas City formation at the #1 Nelson, located in the NW/4 of section 33- T6s- R22W, in Graham County. The new Red Sun West pool discovery was drilled at a location nearly one mile west of production in the Red Sun Field a field Ainsworth discovered in 1988 that has given up over 121,000 bbls of oil from four producing wells. Total depth was called at 3200 ft. Field area is located about 9 miles north and 3 miles west of the town of Bogue, Kansas. (API `15-065-24154)
- **4.) Grand Mesa Operating Company**, Wichita (KS), has discovered new oil reserves in the Lansing-Kansas City (LKC) and Pleasanton formations at their #1-9 O'Brien that was drilled in the SE/4 of section 9- T16s- R29W, Lane County. The wildcat discovery well has established the Hickok Road oil field about 4 miles north and 4.5 miles west of the town of Shields, Kansas. Operator discovered the oil deposits over one mile from nearest production nearby in the multi-pay Jennison North Field, which has produced over 690,000 bbls of oil from the LKC, Marmaton and Cherokee formations since 1984. No completion details have been released by Grand Mesa on their latest find. (API 15-101-22619)
- **5.)** Concorde Resources Corporation, Eufaula (OK), is producing an estimated 15 bbls of oil daily, no water, at the #1A-19 McDaniel new pool discovery well in Logan County. Spotted in the NE/4 of section 19- T15s- R33W, the well is producing crude from Marmaton perforations placed from 4262 to 4266 ft. Rotary total depth is 4653 ft. The new field is named Spirit Butte and is located nearly 11 miles south and 7.5 miles east of Russell Springs, Kansas.

Concorde has also established the new Wild Butte oil field in Logan County, located almost 3 miles north-northwest of the above mentioned #1A-19 McDaniel well. Operator drilled the #1-1 McDaniel to a total depth of 4615 ft in the NW/4 of section 1-T15s-R34W. The well is reportedly flowing an undisclosed amount of oil from Marmaton perforations shot between 4218 to 4222 ft. (API 15-109-21567)

- **6.) VAL Energy**, Wichita (KS), is producing an undisclosed amount of crude from the Marmaton and Cherokee formations at the #1-11 Engelhardt new pool discovery in Sherman County. The 5005 ft well was drilled in the NE/4 of section 11- T8s- R37W, about one mile north and two miles west of Brewster, Kansas. No completion details have been released. Field area lies about two miles southwest of the Gertrude Field, which was discovered by Chizum Oil LLC in mid-2018 with Marmaton oil production. VAL Energy's new field is named Engelhardt Northeast. (API 15-181-20616)
- 7.) Chizum Oil LLC, Andover (KS), has established the Gertrude West Field with the successful completion of the #1-35 Gaskill, spotted in the SW/4 of section 35- T7s- R37W, in Sherman County. The well discovered oil deposits in the Marmaton and Cherokee (Johnson Zone) formations. Completion details are confidential. Total depth was obtained at 5030 ft. Field area is located about 2.5 miles north and 15 miles east of Goodland, Kansas. (API 15-181-20618)
- **8.)** Phillips Exploration Company LLC, Andover (KS), has completed a new pool discovery well in Trego County at the #1-20 -CR Ziegler Graber Unit, spotted in the NW/4 of section 20- T12s- R25W. The wildcat well was drilled to a total depth of 4486 ft by Murfin Drilling Company tools at site located over 2 miles from closest recognized production in the Collyer Townsite Field (2016, Lansing-Kansas City oil). The well is completed for 25 bbl of oil and 5 bbl of water per day from Lansing-Kansas City perfs between 4040 to 4048 ft. The new Texas Trail pool lies about 2.5 miles south of the city of Collyer, Kansas. (API 15-195-23061)
- **9.) Red Oak Energy**, Wichita (KS), has found new oil reserves in the Atoka formation at their #1-30 GTD Land well in Greeley County, southwest Kansas. The wildcat well found the oil deposits over one mile southeast of Moore Johnson Southeast oil field (1990) which has produced over 35,000 bbl of oil from the Morrow formation to date. The GTD new pool discovery was drilled to a total depth of 5059 ft in the SE/4 of section 30- T18s- R42W, about 10.5 miles south of the town of Horace, Kansas. Completion details are confidential. (API 15-071-20888)
- **10.) Murfin Drilling Company**, Wichita (KS) is producing an undisclosed amount of crude oil from perforations made in the Lansing Kansas City formation at the #1-15 Frisbie B in Rawlins County. The well establishes the new Coyote Canyon oil field in the SW/4 of section 15- T2s- R35W, about 4 miles south of the town of Beardsley, Kansas. The new reserves were discovered at drill site located over one mile southeast of known oil production in the Kopriva West Field, which Murfin also discovered in 2017 (LKC oil). The new Frisbie B pool has not been named.(API 15-153-21213)
- 11.) Ritchie Exploration, Wichita (KS) has discovered new oil deposits in Lane Count at their #1 Spece 29-D new pool discovery. The well was drilled to a total depth of 4740 ft in the SE/4 of section 29- T19s- R30W, about 8 miles southwest of the town of Amy, Kansas. The producing formation is currently being held confidential, however, the well lies three-quarters mile north of Marmaton (Pawnee) oil production in the Sutton Township Field. Ritchie also opened the Sutton Township Field in 2016 after the 1 Anderson 32-B, NW/4 in section 32, was initially completed for 80 bbls of oil and 23 bbls water from a perforated depth of 4487 to 4492 ft. Ritchie's new oil field on the Spece 29-D lease has been named Sutton Township North. (API 15-101-22616)

Elsewhere, Ritchie Exploration has established two new unnamed oil fields in Wichita County, west-central Kansas. Both new discoveries found oil deposits in the Marmaton (Altamont) formation. Completion details are currently being held confidential. First, the #1 Whitham - Smith Trust was drilled to a total depth of 4960 ft at site located in the NW/4 of section 35- T16s- R37W. The wildcat well found oil deposits nearly three-quarters mile southwest of the Campas Northeast Field that was established by Wichita-based Mull Drilling Company Inc in 2017. The one-well field has produced nearly 18,000 bbls of oil since it's inception from the Marmaton formation. The new Campas East pool discovery is located about 8 miles northwest on the town of Leoti, Kansas. (API 15-203-20342)

Secondly, Ritchie's #1 Whitham 21-A is producing oil at site in the NE/4 of section 21- T17s- R37W, almost 5 miles north and 2 miles west of Leoti, Kansas. WW Drilling tools bottomed the well at a total depth of 4960 ft. The new Whit pool discovery was made nearly 1.5 miles southeast of Marmaton (Altamont) oil production in the Carwood Field (1957). Ritchie revived production in the once abandoned field in 2015 after the #1 Biermann 8-D produced 48 bbls oil daily from perfs from 4488 to 4494 ft. (API 15-203-20343).



CHANGE SERVICE REQUESTED

KGS BULLETIN May - June 2019

May 2019

5 6 12 13	7	1 8 Tech Mee		10	11
12 13		Tech Mee	ting	10	11
	14	15			
	KGS Bo	ard KGF Boar	16	17	18 AAPG ACE
19 20 AAPG ACE AAPG	G ACE AAPG A	22 ACE AAPG ACI	23 KGF Spri Petroleum	ing Mixer 24	25
26 27	28	29	30	31	

June 2019

Sun	Mon	Tue	Wed	Thu	Fri	Sat
						1
2	3	4	5	6	7	8
9	10	11 KGS Board	12	13	14	15
16	17	18	19	20	21	22
23	24	25	26	27	28	29